

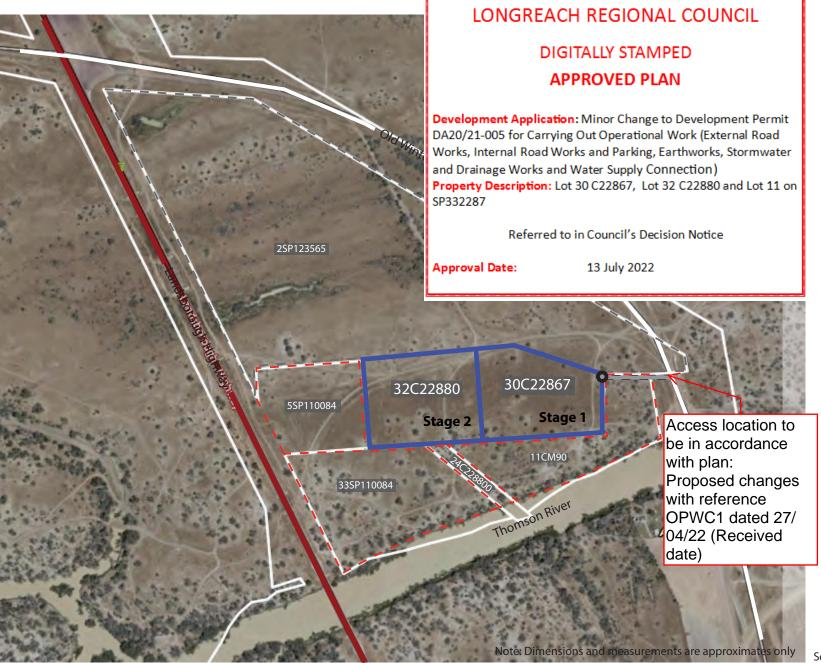
Proposed Changes

OPWMC1

27/04/22 (Received date)

Thomson River Caravan Park Locality Plan

Lot 32 on C22880 and Lot 30 on C22867



Wall Planning & Environmental Consulting

Amended in red by Council 08/07//22

Legend

- Site Property Line
- Unallocated State Land
- Reserve Land
- Highway
- Local Road
 - Proposed Access Road
- Old Bridge
- Proposed point of connection to reticulated water infrastructure

Locality Plan

Project:Thomson River Caravan Park
Location: Longreach, Queensland
Datum: Geocentric Datum of Australia 1994
Projection: Web Mercator EPSG 102100
Local Authority: Longreach Regional Council



0____100 m

1:6000

19 October 2020 MP

Source: Satellite Imagery sourced from Queensland Globe

GENERAL NOTES

- THE CONTRACTOR IS TO VERIFY ALL SURFACE LEVELS. ANY DISCREPANCIES SHALL BE REFERRED TO THE ENGINEER FOR DECISION BEFORE PROCEEDING WITH THE
- THE CONTRACTOR IS RESPONSIBLE FOR ACCURATELY ASCERTAINING THE LOCATION OF EXISTING UNDERGROUND AND OVERHEAD SERVICES PRIOR TO THE COMMENCEMENT OF WORKS
- ALL WORK UNDER THIS CONTRACT SHALL BE CARRIED OUT IN ACCORDANCE WITH REQUIREMENTS OF THE WORKPLACE HEALTH AND SAFETY ACT 2011.

- THESE DRAWINGS SHALL BE READ IN CONJUNCTION WITH ALL ENGINEERS AND OTHER CONSULTANT'S DRAWINGS AND SPECIFICATIONS AND WITH OTHER SUCH WRITTEN INSTRUCTIONS AS MAY BE ISSUED DURING THE COURSE OF THE CONTRACT. ANY DISCREPANCIES SHALL BE REFERRED TO THE ENGINEER BEFORE PROCEEDING WITH THE WORK.
- NO RESPONSIBILITY WILL BE TAKEN FOR DIMENSIONS OBTAINED BY SCALING THESE DRAWINGS
- ALL DIMENSIONS SHALL BE VERIFIED ON SITE BY THE CONTRACTOR WHO SHALL BE RESPONSIBLE FOR THEIR CORRECTNESS.
- THE CONTRACTOR SHALL BE RESPONSIBLE FOR MAINTAINING THE STRUCTURE AND NEIGHBOURING STRUCTURES IN A SAFE AND STABLE CONDITION DURING CONSTRUCTION. NO PART SHALL BE OVER STRESSED.
- ALL WORKMANSHIP AND MATERIALS SHALL BE IN ACCORDANCE WITH THE REQUIREMENTS OF THE CURRENT LOCAL GOVERNMENT SPECS AND THE BY-LAWS AND ORDINANCES OF THE RELEVANT GOVERNMENT AUTHORITY.
- THE CONTRACTOR IS TO LOCATE, IDENTIFY AND ESTABLISH THE CONNECTIVITY OF ALL EXISTING SERVICES WITHIN THE LIMITS OF THE WORKS AND CONFIRM THIS INFORMATION WITH THE ENGINEER PRIOR TO THE COMMENCEMENT OF WORK.
- PROPERTY BOUNDARIES ARE SUBJECT TO CONFIRMATION BY FIELD SURVEY CARRIED OUT BY A REGISTERED SURVEYOR.
- ALL WORK SHALL BE JOINED NEATLY TO EXISTING FEATURES.
- THE CONTRACTOR SHALL BE RESPONSIBLE FOR PROVIDING ALL MEASURING DEVICES, SAFETY EQUIPMENT AND MACHINERY REQUIRED TO CARRY OUT INSPECTIONS AS SPECIFIED OR REQUESTED
- THE CONTRACTOR SHALL RESTORE ALL EXTERNAL AREAS TO THE SITE, TO THEIR ORIGINAL CONDITION UPON COMPLETION OF THE WORKS.

EARTHWORKS

- THE CONTRACTOR IS TO STRIP THE CONSTRUCTION AREA OF ALL GRASS, SHRUBS, RUBBISH, DELETERIOUS MATERIAL AND UNSUITABLE TOPSOIL AS NOMINATED BY THE ENGINEER. DISPOSAL OF THIS UNSUITABLE MATERIAL IS TO BE ON SITE. TOPSOIL APPROVED BY THE CLIENT FOR REUSE, IS TO BE STOCKPILED ON SITE AS DIRECTED. BULK EARTHWORKS IS TO BE CARRIED OUT IN ACCORDANCE WITH COUNCIL STANDARDS AND THE REQUIREMENTS OF AS3798
- THE CONTRACTOR SHALL PROVIDE DETAILS OF ALL TESTING TO THE ENGINEER PROGRESSIVELY THROUGH THE WORKS AND NOTIFY THE ENGINEER OF ANY NON-CONFORMANCES. ALL NON CONFORMING WORK IS TO BE RECTIFIED. PRIOR TO WORKS PROCEEDING, PROOF ROLL THE FILL AREA SUBGRADE. REMOVE SOFT AND OR COMPRESSIBLE ZONES AND REPLACE WITH SELECT SITE MATERIAL COMPACTED TO A DENSITY CONSISTENT WITH THAT NOTED FOR THE PROPOSED FILLING.
- PROOF ROLLING NOMINATED SHALL BE CARRIED OUT USING A SINGLE AXLE HIGHWAY TRUCK WITH A REAR AXLE LOAD NOT LESS THAN 10 TONNES TYRES INFLATED TO 550kPa OR APPROVED EQUIVALENT. EQUIPMENT LABOUR AND LOADING REQUIRED FOR PROOF ROLLING IS TO BE PROVIDED BY THE CONTRACTOR
- ALL FILL UNDER FOOTINGS AND SLABS SHALL BE COMPACTED IN LAYERS NOT GREATER THAN 150mm TO 100% STANDARD COMPACTION FOR COHESIVE MATERIALS OR A DENSITY INDEX OF NOT LESS THAN 70% FOR NON COHESIVE MATERIALS.
- TESTS SHALL BE CONDUCTED ON FILL AS REQUIRED BY THE CERTIFYING ENGINEER TO CONFIRM COMPACTION.
- IT IS THE CONTRACTORS RESPONSIBILITY TO PROTECT THE SITE AND SURROUNDING AREAS FROM DAMAGE RESULTING FROM STORMWATER RUNOFF. TEMPORARY DIVERSION DRAINS AND OR OTHER DRAINAGE CONTROL DEVICES ARE TO BE IMPLEMENTED BY THE CONTRACTOR DURING CONSTRUCTION TO MINIMISE THE EFFECTS OF
- IMPORTED FILL MATERIAL SHALL BE GRANULAR FILL. ALL FILL MATERIAL PLACED ON THE SITE COMPRISING ONLY NATURAL EARTH AND ROCK IS TO BE FREE OF CONTAMINANTS (AS DEFINED BY SECTION 11 OF THE ENVIROMENTAL PROTECTION ACT (EPA) 1994), NOXIOUS, HAZARDOUS, DELETERIOUS AND ORGANIC MATERIALS.
- REFER TO LOCAL AUTHORITY DESIGN AND CONSTRUCTION MANUAL FOR ALLOWABLE CONSTRUCTION TOLERANCES.
- IMPORTED FILL FOR BUILDING PAD SHALL MEET THE REQUIREMENTS OF AS3798 FOR IMPORTED FILL
- BUILDING PAD TO BE KEYED INTO NATURAL SURFACE AFTER TOPSOIL STRIP

- THE DATUM FOR ALL LEVELS IS THE AUSTRALIAN HEIGHT DATUM IN METRES AND PROJECTIONS ARE BASED ON GDA94 MGA ZONE 55 COORDINATE
- DETAILED SURVEY WAS CARRIED OUT BY HOFFMANN SURVEYORS DRG REF: 64236DS210720SC
- PROPERTY BOUNDARIES, WHERE SHOWN, ARE COMPILED FROM THE DCDB. THE ACCURACY OF PROPERTY BOUNDARIES IS NOT TO BE RELIED UPON.
- SOME SERVICES HAVE BEEN EXPOSED AND LOCATED BUT OTHER SERVICE POSITIONS ARE DERIVED FROM SURFACE FEATURES ONLY. PRIOR TO EXCAVATION THE RELEVANT AUTHORITY SHOULD BE CONTACTED FOR DETAILED LOCATION OF ALL SERVICES.

EXCAVATION ADJACENT TO POWER POLES

pproval Date:

- POSSIBLE TRENCH SHORING REQUIREMENTS NEAR POWER POLES TO BE COORDINATED WITH ERGON AND THE APPROPRIATE APPROVALS TO BE OBTAINED FROM ERGON PRIOR TO CONSTRUCTION COMMENCEMENT.
- ANY TRENCHING REQUIREMENTS ADJACENT TO EXISTING POWER POLES SHALL HAVE THE POWER POLES ADEQUATELY SUPPORTED DURING TRENCHING AND BACKFILLING OPERATIONS. A CERTIFIED ENGINEERING ASSESSMENT OF THE COMPACTION OF BACKFILL MATERIAL IS TO BE PROVIDED TO AND ASSESSED BY ERGON TO ENSURE POLE STABILITY BEFORE REMOVAL OF ADDITIONAL SUPPORT
- ALL CONSTRUCTION WITHIN 3m OF OVERHEAD POWER LINES REFER TO 'BS001405R107ver2 ELECTRICITY ENTITY REQUIREMENTS: WORKING NEAR OVERHEAD AND UNDERGROUND ELECTRIC LINES' FROM ERGON ENERGY.

EN<u>VIRO</u>NMENTAL

ΤH

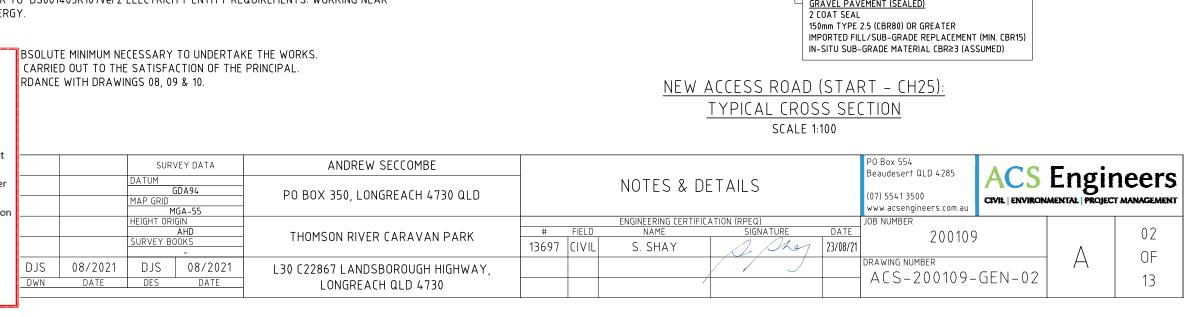
SIT

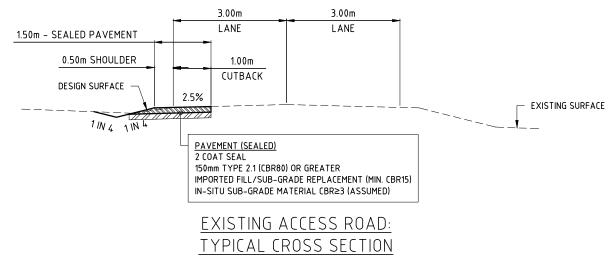
ER 3.

		DIGITALLY STAMPED						
		APPROVED PLAN						
		Development Application: Minor Change to Development Permit DA20/21-005 for Carrying Out Operational Work (External Road Works, Internal Road Works and Parking, Earthworks, Stormwater and Drainage Works and Water Supply Connection) Property Description: Lot 30 C22867, Lot 32 C22880 and Lot 11 on SP332287						
Α	FOR	Referred to in Council's Decision Notice						

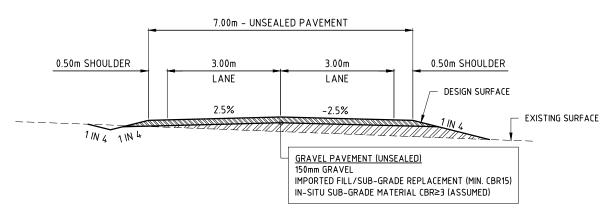
LONGREACH REGIONAL COUNCIL

13 July 2022

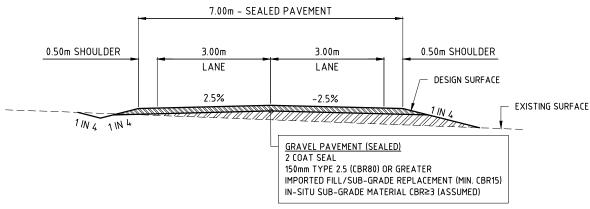


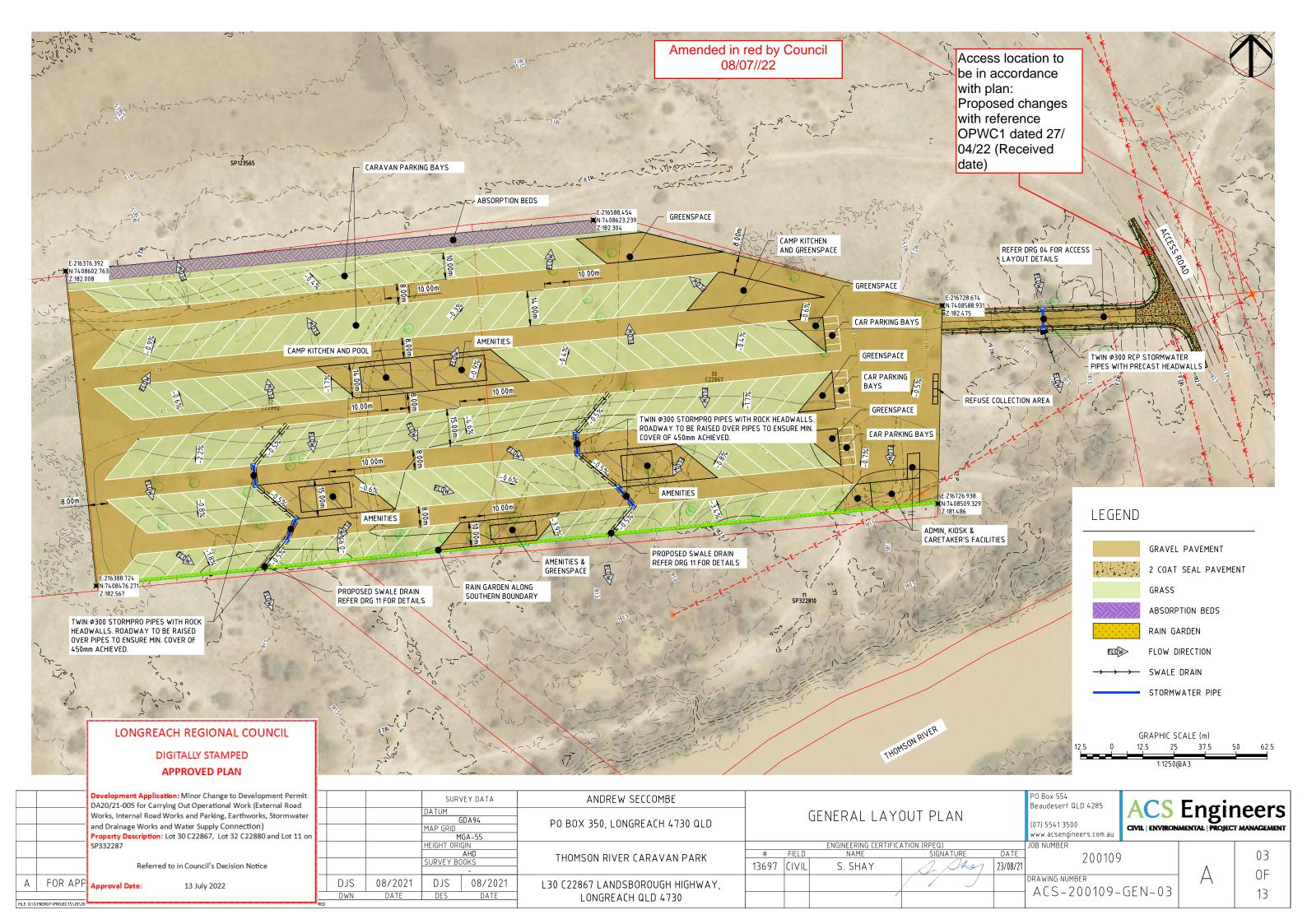


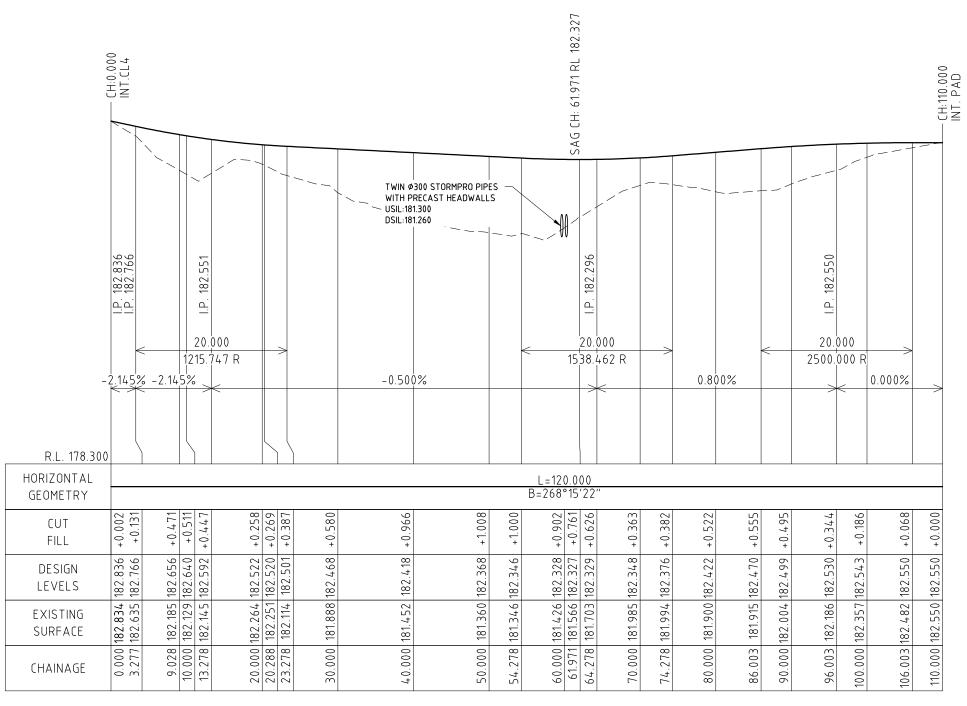
SCALE 1:100



NEW ACCESS ROAD (CH25 - END): TYPICAL CROSS SECTION **SCALE 1:100**



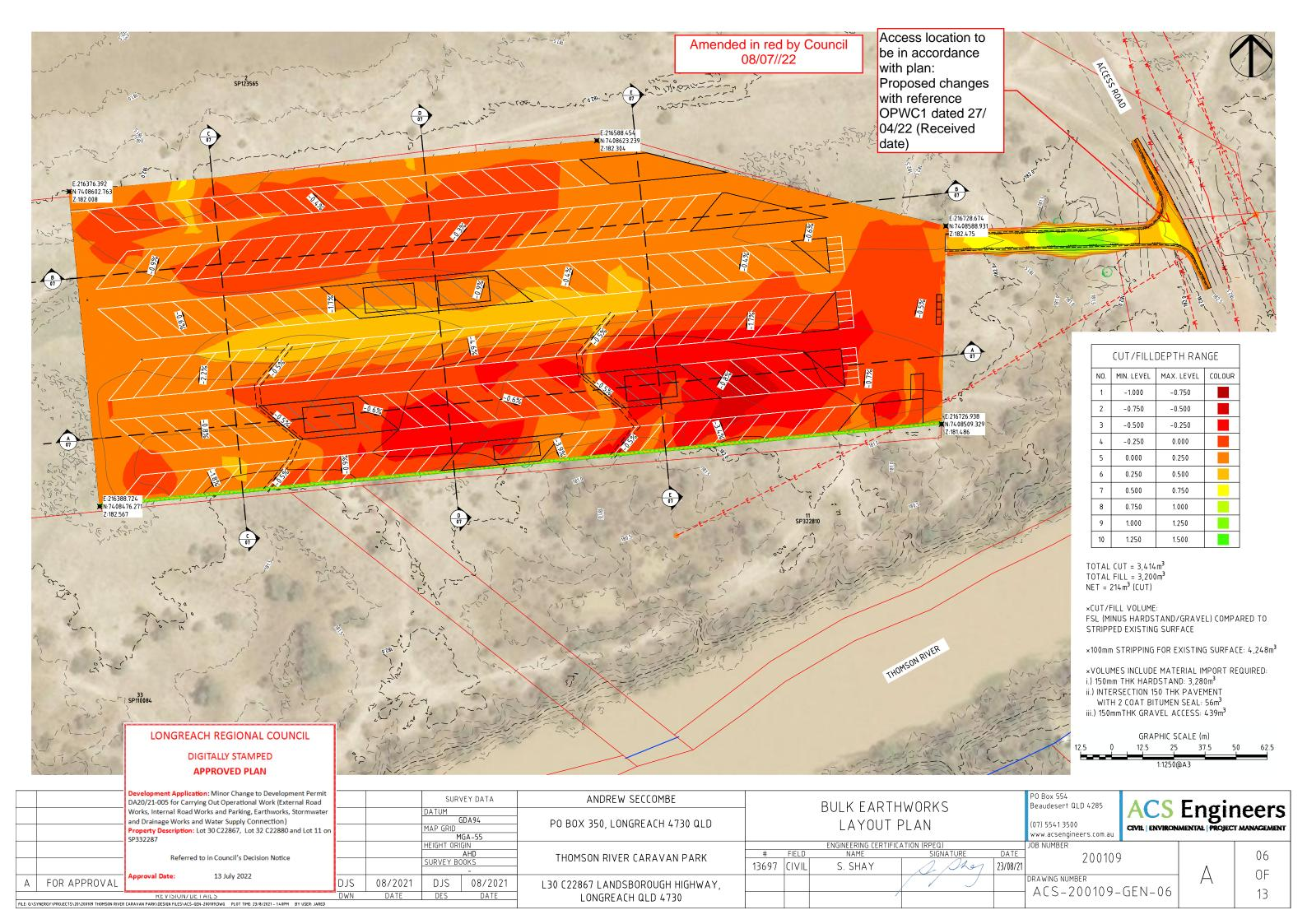





LONGREACH REGIONAL COUNCIL

CL3 CH:0.000 TO CH:120.000 SCALES: HORIZONTAL 1:500 VERTICAL 1:50

DIGITALLY STAMPED **APPROVED PLAN** ment Application: Minor Change to Development Permit DA20/21-005 for Carrying Out Operational Work (External Road P0 Box 554 SURVEY DATA ANDREW SECCOMBE ACS Engineers CEVIL | ENVIRONMENTAL | PROJECT MANAGEMENT Works, Internal Road Works and Parking, Earthworks, Stormwater ACCESS ROAD Beaudesert QLD 4285 and Drainage Works and Water Supply Connection) GDA94 Property Description: Lot 30 C22867, Lot 32 C22880 and Lot 11 on PO BOX 350, LONGREACH 4730 QLD LONGITUDINAL SECTION (07) 5541 3500 SP332287 MGA-55 HEIGHT ORIGIN www.acsengineers.com.au ENGINEERING CERTIFICATION (RPEQ NAME SIGN JOB NUMBER Referred to in Council's Decision Notice 05 THOMSON RIVER CARAVAN PARK 200109 13697 CIVIL S. SHAY 23/08/21 May 13 July 2022 OF FOR APPRO' DJS 08/2021 DJS 08/2021 L30 C22867 LANDSBOROUGH HIGHWAY, ACS-200109-GEN-05 13 REVISION/DETAILS LONGREACH QLD 4730 FILE: G:\SYNERGY\PROJECTS\20\200109 THOMSON RIVER CARAVAN PARK\DESIGN FILES\ACS-GEN-200109.DWG PLOT TIME: 23/8/2021 - 1:40PM BY USER: JARED





GENERAL

- ADDITIONAL EROSION AND SEDIMENT CONTROL MEASURES MUST BE IMPLEMENTED AND A REVISED EROSION AND SEDIMENT CONTROL PLAN (ESCP) MUST BE SUBMITTED FOR APPROVAL IN THE EVENT THAT SITE CONDITIONS CHANGE SIGNIFICANTLY FROM THOSE CONSIDERED WITHIN THE ESCP.
- 2. WHERE THERE IS A HIGH PROBABILITY THAT SERIOUS OR MATERIAL ENVIRONMENTAL HARM MAY OCCUR AS A RESULT OF SEDIMENT LEAVING THE SITE, APPROPRIATE ADDITIONAL EROSION AND SEDIMENT CONTROL MEASURES MUST BE IMPLEMENTED SUCH THAT ALL REASONABLE AND PRACTICABLE MEASURES ARE BEING TAKEN TO PREVENT OR MINIMISE SUCH HARM. ONLY THOSE WORKS NECESSARY TO MINIMISE OR PREVENT ENVIRONMENTAL HARM SHALL BE CONDUCTED ON-SITE PRIOR TO APPROVAL OF THE AMENDED (ESCP).
- 3. IN CIRCUMSTANCES WHERE IT IS CONSIDERED NECESSARY TO PREPARE AN AMENDED EROSION AND SEDIMENT CONTROL PLAN (ESCP). AND WHERE THE DELIVERY OF SUCH AN AMENDED ESCP IS NOT IMMINENT, THEN ALL NECESSARY NEW OR MODIFIED EROSION AND SEDIMENT CONTROL WORKS MUST BE IN ACCORDANCE TO WITH IECA (2008) BEST PRACTICE EROSION & SEDIMENT CONTROL. UPON APPROVAL OF THE AMENDED ESCP, ALL WORKS MUST BE IMPLEMENTED IN ACCORDANCE WITH THE AMENDED PLAN.

- 1. PRIOR TO THE COMMENCEMENT OF SITE WORKS, THE LOCATION OF THE SITE ACCESS POINT(S) MUST BE VERIFIED WITH SRRC
- 2. SITE ACCESS IS RESTRICTED TO ONE LOCATION.
- 3. SITE EXIT POINTS MUST BE APPROPRIATELY MANAGED TO MINIMISE THE RISK OF SEDIMENT BEING TRACKED ONTO SEALED, PUBLIC ROADWAYS.
- 4. STORMWATER RUNOFF FROM ACCESS ROADS AND STABILISED ENTRY/EXIT POINTS MUST DRAIN TO AN APPROPRIATE SEDIMENT CONTROL DEVICE.

- 1. ALL REASONABLE AND PRACTICABLE MEASURES MUST BE TAKEN TO OBTAIN THE MAXIMUM BENEFIT FROM EXISTING TOPSOIL, INCLUDING:
- (i) WHERE THE PROPOSED AREA OF SOIL DISTURBANCE DOES NOT EXCEED 2500m2, AND THE TOPSOIL DOES NOT CONTAIN UNDESIRABLE WEED SEED, THE TOP 100mm OF SOIL LOCATED WITHIN AREAS OF PROPOSED SOIL DISTURBANCE (INCLUDING STOCKPILE AREAS) MUST BE STRIPPED AND STOCKPILED SEPARATELY FROM THE REMAINING SOIL.
- (ii) WHERE THE PROPOSED AREA OF SOIL DISTURBANCE EXCEEDS 2500m2, AND THE TOPSOIL DOES NOT CONTAIN UNDESIRABLE WEED SEED, THE TOP 50mm OF SOIL MUST BE STRIPPED AND STOCKPILED SEPARATELY FROM THE REMAINING TOPSOIL, AND SPREAD AS A FINAL SURFACE SOIL.
- (iii) IN AREAS WHERE THE TOPSOIL CONTAINS UNDESIRABLE WEED SEED, THE AFFECTED SOIL MUST BE SUITABLY BURIED OR REMOVED FROM THE SITE.
- 2. STOCKPILES OF ERODIBLE MATERIAL THAT HAS THE POTENTIAL TO CAUSE ENVIRONMENTAL HARM IF DISPLACED, MUST BE
- (i) APPROPRIATELY PROTECTED FROM WIND, RAIN, CONCENTRATED SURFACE FLOW AND EXCESSIVE UP-SLOPE STORMWATER SURFACE FLOWS.
- (ii) LOCATED AT LEAST 2m FROM ANY HAZARDOUS AREA, RETAINED VEGETATION, OR CONCENTRATED DRAINAGE LINE.
- (iii) LOCATED UP-SLOPE OF AN APPROPRIATE SEDIMENT CONTROL SYSTEM.
- (iv) PROVIDED WITH AN APPROPRIATE PROTECTIVE COVER (SYNTHETIC, MULCH OR VEGETATIVE) IF THE MATERIALS ARE LIKELY TO BE STOCKPILED FOR MORE THAN 28 DAYS.
- (v) PROVIDED WITH AN APPROPRIATE PROTECTIVE COVER (SYNTHETIC, MULCH OR VEGETATIVE) IF THE MATERIALS ARE LIKELY TO BE STOCKPILED FOR MORE THAN 10 DAYS DURING THOSE MONTHS THAT HAVE A HIGH EROSION RISK.
- (vi) PROVIDED WITH AN APPROPRIATE PROTECTIVE COVER (SYNTHETIC, MULCH OR VEGETATIVE) IF THE MATERIALS ARE LIKELY TO BE STOCKPILED FOR MORE THAN 5 DAYS DURING THOSE MONTHS THAT HAVE A EXTREME EROSION RISK.
- 3. A SUITABLE FLOW DIVERSION SYSTEM MUST BE ESTABLISHED IMMEDIATELY UP-SLOPE OF A STOCKPILE OF ERODIBLE MATERIAL THAT HAS THE POTENTIAL TO CAUSE ENVIRONMENTAL HARM IF DISPLACED, IF THE UP-SLOPE CATCHMENT AREA DRAINING TO THE STOCKPILE EXCEEDS 1500 m²

SITE MANAGEMENT

14. ALL FILL MATERIAL PLA

- ALL OFFICE FACILITIES AND OPERATIONAL ACTIVITIES MUST BE LOCATED SUCH THAT ANY LIQUID EFFLUENT (E.G. PROCESS WATER, WASH-DOWN WATER, EFFLUENT FROM EQUIPMENT CLEANING, OR PLANT WATERING), CAN BE TOTALLY CONTAINED AND TREATED WITHIN THE SITE.
- 2. THE CONSTRUCTION SCHEDULE MUST AIM TO MINIMISE THE DURATION THAT ANY AND ALL AREAS OF SOIL ARE EXPOSED TO THE EROSIVE EFFECTS OF WIND, RAIN AND SURFACE WATER.
- 3. LAND-DISTURBING ACTIVITIES MUST BE UNDERTAKEN IN ACCORDANCE WITH THE (ESCP) AND ASSOCIATED DEVELOPMENT CONDITIONS.
- 4. LAND-DISTURBING ACTIVITIES MUST BE UNDERTAKEN IN SUCH A MANNER THAT ALLOWS ALL REASONABLE AND PRACTICABLE MEASURES TO BE UNDERTAKEN TO:
- (i) ALLOW STORMWATER TO PASS THROUGH THE SITE IN A CONTROLLED MANNER AND AT NON-EROSIVE FLOW VELOCITIES UP TO THE SPECIFIED DESIGN STORM DISCHARGE;
- (ii) MINIMISE SOIL EROSION RESULTING FROM RAIN, WATER FLOW AND/OR WIND;
- (iii) MINIMISE ADVERSE EFFECTS OF SEDIMENT RUNOFF, INCLUDING SAFETY ISSUES;
- (iv) PREVENT, OR AT LEAST MINIMISE, ENVIRONMENTAL HARM RESULTING FROM WORK-RELATED SOIL EROSION AND SEDIMENT RUNOFF;
- (v) ENSURE THAT THE VALUE AND USE OF LAND/PROPERTIES ADJACENT TO THE DEVELOPMENT (INCLUDING ROADS) ARE NOT DIMINISHED AS A RESULT OF THE ADOPTED ESC
- 5. ALL EROSION AND SEDIMENT CONTROL MEASURES MUST CONFORM TO THE STANDARDS AND SPECIFICATIONS CONTAINED IN:
- (i) THE DEVELOPMENT APPROVAL CONDITION ISSUED BY LRC: AND
- (ii) THE APPROVED ESCP AND SUPPORTING DOCUMENTATION; OR
- (iii) THE LATEST VERSION OF IECA (2008) BEST PRACTICE EROSION & SEDIMENT CONTROL IF THE STANDARDS AND SPECIFICATIONS ARE NOT CONTAINED IN THE APPROVED ESCP
- 6. ANY WORKS THAT MAY CAUSE SIGNIFICANT SOIL DISTURBANCE AND ARE ANCILLARY TO ANY ACTIVITY FOR WHICH REGULATORY BODY APPROVAL IS REQUIRED, MUST NOT COMMENCE BEFORE THE ISSUE OF THAT APPROVAL.
- ADDITIONAL AND/OR ALTERNATIVE ESC MEASURES MUST BE IMPLEMENTED IN THE EVENT THAT LRC IDENTIFIES THAT UNACCEPTABLE OFF-SITE SEDIMENTATION IS OCCURRING AS A
- 8. LAND-DISTURBING ACTIVITIES MUST NOT CAUSE UNNECESSARY SOIL DISTURBANCE IF AN ALTERNATIVE CONSTRUCTION PROCESS IS AVAILABLE THAT ACHIEVES THE SAME OR EQUIVALENT OUTCOMES AT AN EQUIVALENT COST.
- 9. SEDIMENT (INCLUDING CLAY, SILT, SAND, GRAVEL, SOIL, MUD, CEMENT AND CERAMIC WASTE) DEPOSITED OFF THE SITE AS A DIRECT RESULT OF AN ON-SITE ACTIVITY, MUST BE COLLECTED AND THE AREA APPROPRIATELY CLEANED/REHABILITATED AS SOON AS REASONABLE AND PRACTICABLE, AND IN A MANNER THAT GIVES APPROPRIATE CONSIDERATION TO THE SAFETY AND ENVIRONMENTAL RISKS ASSOCIATED WITH THE SEDIMENT DEPOSITION.
- 10. ALL WASTE INCLUDING PETROLEUM AND OIL-BASED PRODUCTS, MUST BE PREVENTED FROM ENTERING AN INTERNAL WATER BODY, OR AN EXTERNAL DRAIN, STORMWATER SYSTEM, OR WATER BODY
- 11. ALL FLAMMABLE AND COMBUSTIBLE LIQUIDS, INCLUDING ALL LIQUID CHEMICALS IF SUCH CHEMICALS COULD POTENTIALLY BE WASHED OR DISCHARGED FROM THE SITE, ARE STORED AND HANDLED ON-SITE IN ACCORDANCE WITH RELEVANT STANDARDS SUCH AS AS1940 THE STORAGE AND HANDLING OF FLAMMABLE AND COMBUSTIBLE LIQUIDS

AND IS TO BE FREE OF CONTAMINANTS, BE FREE DRAINING, AND BE COMPACTED IN LAYERS NOT

- 12. NO MORE THAN 150m OF A STORMWATER SEWER LINE OR OTHER SERVICE TRENCH MUST TO BE OPEN AT ANY ONE TIME
- 13. SITE SPOIL MUST BE LAWFULLY DISPOSED OF IN A MANNER THAT DOES NOT RESULT IN ONGOING SOIL EROSION OR ENVIRONMENTAL HARM.

EXCEEDING 300mm TO		9.	S, DE I REE DRAINING,	AND DE COMPACIED IN LATERS NOT							
	DIGITALLY STAMPED										
	APPROVED PLAN										
	Development Application: Minor Change to Development Permit		URVEY DATA	ANDREW SECCOMBE	FDNS	ION & SEDIME		PO Box 554 Beaudesert QLD 4285	ACC E	- - -	
	DA20/21-005 for Carrying Out Operational Work (External Road Works, Internal Road Works and Parking, Earthworks, Stormwater and Drainage Works and Water Supply Connection)	DATUM MAP GRII	GDA94 D MGA-55	PO BOX 350, LONGREACH 4730 QLD	LINUS	NOTES		(07) 5541 3500 www.acsengineers.com.au	CEVIL ENVIRONMEN	Engin	
	Property Description: Lot 30 C22867, Lot 32 C22880 and Lot 11 on SP332287	HEIGHT	ORIGIN AHD	THOMSON RIVER CARAVAN PARK	# FIELD	ENGINEERING CERTIFICA NAME	SIGNATURE DATE	JOB NUMBER 200109			08
	Referred to in Council's Decision Notice	SURVEY	- BUUKS		13697 CIVIL	S. SHAY	23/08/21			\wedge	ΩE
A FOR APPROVAL		DJS 08/2021 DJS DWN DATE DES	08/2021 DATE	L30 C22867 LANDSBOROUGH HIGHWAY, LONGREACH QLD 4730		A		DRAWING NUMBER ACS-200109-	GEN-08	\vdash	13
TIEE- G-13 THERQT IT ROJECTS 120 120 109 THOPISON P	KIY -										

DRAINAGE CONTROL

- ALL DRAINAGE CONTROL MEASURES MUST BE APPLIED AND MAINTAINED IN ACCORDANCE WITH THE CONSTRUCTION PLANS.
- 2 WHEREVER REASONABLE AND PRACTICABLE STORMWATER RUNGEE ENTERING THE SITE FROM EXTERNAL AREAS, AND NON-SEDIMENT LADEN (CLEAN) STORMWATER RUNGEE ENTERING A WORK AREA OF AREA OF SOIL DISTURBANCE, MUST BE DIVERTED AROUND OR THROUGH THAT AREA IN A MANNER THAT MINIMISES SOIL EROSION AND THE CONTAMINATION OF THAT WATER FOR ALL DISCHARGES UP TO THE SPECIFIED DESIGN STORM DISCHARGE
- 3. DURING THE CONSTRUCTION PERIOD, ALL REASONABLE AND PRACTICABLE MEASURES MUST BE IMPLEMENTED TO CONTROL FLOW VELOCITIES IN SUCH A MANNER THAN PREVENTS SOIL EROSION ALONG DRAINAGE PATHS AND AT THE ENTRANCE AND EXIT OF ALL DRAINS AND DRAINAGE PIPES DURING ALL STORMS UP TO THE RELEVANT DESIGN STORM DISCHARGE.
- 4. TO THE MAXIMUM DEGREE REASONABLE AND PRACTICABLE, ALL WATERS DISCHARGED DURING THE CONSTRUCTION PHASE MUST DISCHARGE ONTO STABLE LAND, IN A NON-EROSIVE
- 5. WHEREVER REASONABLE AND PRACTICABLE, "CLEAN" SURFACE WATERS MUST BE DIVERTED AWAY FROM SEDIMENT CONTROL DEVICES AND ANY UNTREATED, SEDIMENT-LADEN
- 6. DURING THE CONSTRUCTION PERIOD, ROOF WATER MUST BE MANAGED IN A MANNER THAT MINIMISES SOIL EROSION THROUGHOUT THE SITE, AND SITE WETNESS WITHIN ACTIVE WORK AREAS.

EROSION CONTROL

- 1. ALL EROSION CONTROL MEASURES MUST BE APPLIED AND MAINTAINED IN ACCORDANCE WITH IECA (2008) BEST PRACTICE EROSION & SEDIMENT CONTROL AND STANDARD DRAWINGS 'HTTP://WWW.AUSTIECA.COM.AU/PUBLICATIONS/BOOK-6-STANDARD-DRAWINGS'.
- 2. THE APPLICATION OF LIQUID-BASED DUST SUPPRESSION MEASURES MUST ENSURE THAT SEDIMENT-LADEN RUNOFF RESULTING FROM SUCH MEASURES DOES NOT CREATE A
- 3. ALL TEMPORARY EARTH BANKS, FLOW DIVERSION SYSTEMS, AND EMBANKMENTS ASSOCIATED WITH CONSTRUCTED SEDIMENT BASINS MUST BE MACHINE-COMPACTED, SEEDED AND MULCHED FOR THE PURPOSE OF ESTABLISHING A TEMPORARY VEGETATIVE COVER WITHIN 10 DAYS AFTER GRADING.
- 4. UNPROTECTED SLOPE LENGTHS MUST NOT EXCEED 80m, OR AN EQUIVALENT VERTICAL FALL OF 3m DURING THE CONSTRUCTION PERIOD.
- 5. THE CONSTRUCTION AND STABILISATION OF EARTH BATTERS STEEPER THAN 6:1 (H:V) MUST BE STAGED SUCH THAT NO MORE THAN 3 VERTICAL-METRES OF ANY BATTER IS EXPOSED TO RAINFALL AT ANY INSTANT.
- 6. SYNTHETIC REINFORCED EROSION CONTROL MATS AND BLANKETS MUST NOT BE PLACED WITHIN, OR ADJACENT TO, RIPARIAN ZONES AND WATERCOURSES IF SUCH MATERIALS ARE LIKELY TO CAUSE ENVIRONMENTAL HARM TO WILDLIFE OR WILDLIFE HABITATS.
- 7. A MINIMUM 60% GROUND COVER MUST BE ACHIEVED ON ALL NON-COMPLETED EARTHWORKS EXPOSED TO ACCELERATED SOIL EROSION IF FURTHER CONSTRUCTION ACTIVITIES OR SOIL DISTURBANCES ARE LIKELY TO BE SUSPENDED FOR MORE THAN 30 DAYS DURING THOSE MONTHS WHEN THE EXPECTED RAINFALL IS LESS THAN 30mm; MINIMUM 70% COVER WITHIN 30 DAYS IF BETWEEN 30 AND 45mm; MINIMUM 70% COVER WITHIN 20 DAYS IF BETWEEN 45 AND 100mm; MINIMUM 75% COVER WITHIN 10 DAYS IF BETWEEN 100 AND 225mm; AND MINIMUM 80% COVER WITHIN 5 DAYS IF GREATER THAN 225mm. (ALTERNATIVE TO ABOVE)

SEDIMENT CONTROL

- 1. ALL SEDIMENT CONTROL MEASURES MUST BE APPLIED AND MAINTAINED IN ACCORDANCE WITH IECA (2008) BEST PRACTICE EROSION & SEDIMENT CONTROL AND STANDARD DRAWINGS 'HTTP://WWW.AUSTIECA.COM.AU/PUBLICATIONS/BOOK-6-STANDARD-DRAWINGS'.
- 2. OPTIMUM BENEFIT MUST BE MADE OF EVERY OPPORTUNITY TO TRAP SEDIMENT WITHIN THE WORK SITE, AND AS CLOSE AS PRACTICABLE TO ITS SOURCE.
- 3. SEDIMENT TRAPS MUST BE INSTALLED AND OPERATED TO BOTH COLLECT AND RETAIN SEDIMENT.
- 4. THE POTENTIAL SAFETY RISK OF A PROPOSED SEDIMENT TRAP TO SITE WORKERS AND THE PUBLIC MUST BE GIVEN APPROPRIATE CONSIDERATION, ESPECIALLY THOSE DEVICES LOCATED WITHIN PUBLICLY ACCESSIBLE AREAS.
- 5. ALL REASONABLE AND PRACTICABLE MEASURES MUST BE TAKEN TO PREVENT, OR AT LEAST MINIMISE, THE RELEASE OF SEDIMENT FROM THE SITE.
- 6. SUITABLE ALL-WEATHER MAINTENANCE ACCESS MUST BE PROVIDED TO ALL SEDIMENT CONTROL DEVICES.
- 7. SEDIMENT CONTROL DEVICES MUST BE DE-SILTED AND MADE FULLY OPERATIONAL AS SOON AS REASONABLE AND PRACTICABLE AFTER A SEDIMENT-PRODUCING EVENT, WHETHER NATURAL OR ARTIFICIAL, IF THE DEVICE'S SEDIMENT RETENTION CAPACITY FALLS BELOW 75% OF ITS DESIGN RETENTION CAPACITY.
- 8. MATERIALS, WHETHER LIQUID OR SOLID, REMOVED FROM SEDIMENT CONTROL DEVICES DURING MAINTENANCE OR DECOMMISSIONING, MUST BE DISPOSED OF IN A MANNER THAT DOES NOT CAUSE ONGOING SOIL EROSION OR ENVIRONMENTAL HARM.

SITE REHABILITATION

- 1. ALL DISTURBED AREAS IDENTIFIED AS VERY LOW, LOW, MEDIUM, HIGH, OR EXTREME EROSION RISK MUST BE SUITABLY STABILISED WITHIN 30, 30, 20, 10 OR 5 DAYS RESPECTIVELY, OR PRIOR TO ANTICIPATED RAINFALL, WHICHEVER IS THE GREATER, FROM THE DAY THAT SOIL DISTURBANCES ON THE AREA HAVE BEEN FINALISED.
- 2. A MINIMUM 60% GROUND COVER MUST BE ACHIEVED ON ALL COMPLETED EARTHWORKS EXPOSED TO ACCELERATED SOIL EROSION WITHIN 30 DAYS DURING THOSE MONTHS WHEN THE EXPECTED RAINFALL IS LESS THAN 30mm; MINIMUM 70% COVER WITHIN 30 DAYS IF BETWEEN 30 AND 45mm; MINIMUM 70% COVER WITHIN 20 DAYS IF BETWEEN 45 AND 100mm; MINIMUM 75% COVER WITHIN 10 DAYS IF BETWEEN 100 AND 225mm; AND MINIMUM 80% COVER WITHIN 5 DAYS IF GREATER THAN 225mm. (ALTERNATIVE TO ABOVE)
- 3. NO COMPLETED EARTHWORK SURFACE MUST REMAIN DENUDED FOR LONGER THAN 60 DAYS.
- 4. THE TYPE OF GROUND COVER APPLIED TO COMPLETED EARTHWORKS IS COMPATIBLE WITH THE ANTICIPATED LONG-TERM LAND USE. ENVIRONMENTAL RISK. AND SITE REHABILITATION
- 5. UNLESS OTHERWISE DIRECTED BY THE SUPERINTENDENT OR WHERE DIRECTED BY THE APPROVED REVEGETATION PLAN, TOPSOIL MUST BE PLACED AT A MINIMUM DEPTH OF 75mm ON SLOPES 4:1 (H:V) OR FLATTER, AND 50mm ON SLOPES STEEPER THAN 4:1.
- 6. SOIL AMELIORANTS MUST BE ADDED TO THE SOIL IN ACCORDANCE WITH THE APPROVED LANDSCAPE/REVEGETATION PLANS AND/OR SOIL ANALYSIS.
- 7. TEMPORARY SITE STABILISATION PROCEDURES MUST COMMENCE AT LEAST 30 DAYS PRIOR TO THE NOMINATED SITE SHUTDOWN DATE. AT LEAST 70% STABLE COVER OF ALL UNSTABLE AND/OR DISTURBED SOIL SURFACES MUST BE ACHIEVED PRIOR TO ANY SHUTDOWN. THE STABILISATION WORKS MUST NOT RELY UPON THE LONGEVITY OF NON-VEGETATED EROSION CONTROL BLANKETS, OR TEMPORARY SOIL BINDERS.
- 8. ALL UNSTABLE OR DISTURBED SOIL SURFACES MUST BE ADEQUATELY STABILISED AGAINST EROSION (MINIMUM 70%) PRIOR TO COMMENCEMENT OF USE, OR SURVEY PLAN

SITE MAINTENANCE

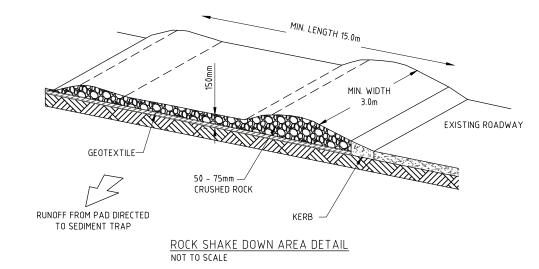
- 1. ALL EROSION AND SEDIMENT CONTROL MEASURES, INCLUDING DRAINAGE CONTROL MEASURES, MUST BE MAINTAINED IN PROPER WORKING ORDER AT ALL TIMES DURING THEIR OPERATIONAL LIVES.
- 2. ALL TEMPORARY EROSION AND SEDIMENT CONTROL MEASURES, INCLUDING DRAINAGE CONTROL MEASURES, MUST BE FULLY OPERATIONAL AND MAINTAINED IN PROPER WORKING ORDER AT ALL TIMES DURING THE MAINTENANCE PERIOD AS SPECIFIED BY TMR.
- 3. ALL TEMPORARY EROSION AND SEDIMENT CONTROL MEASURES, INCLUDING DRAINAGE CONTROL MEASURES, MUST BE REMOVED AFTER ACHIEVING A SATISFACTORY "OFF-MAINTENANCE INSPECTION" BY LRC.
- 4. ALL DRAINAGE, EROSION AND SEDIMENT CONTROL MEASURES MUST BE INSPECTED:
- (i) AT LEAST DAILY (WHEN WORK IS OCCURRING ON-SITE);
- (ii) AT LEAST WEEKLY (WHEN WORK IS NOT OCCURRING ON-SITE);
- (iii) WITHIN 24 HOURS OF EXPECTED RAINFALL; AND
- (iv) WITHIN 18 HOURS OF A RAINFALL EVENT OF SUFFICIENT INTENSITY AND DURATION TO CAUSE RUNOFF ON-SITE).
- 5. WASHING/FLUSHING OF SEALED ROADWAYS MUST ONLY OCCUR WHERE SWEEPING HAS FAILED TO REMOVE SUFFICIENT SEDIMENT AND THERE IS A COMPELLING NEED TO REMOVE THE REMAINING SEDIMENT (E.G. FOR SAFETY REASONS). IN SUCH CIRCUMSTANCES, ALL REASONABLE AND PRACTICABLE SEDIMENT CONTROL MEASURES MUST BE USED TO PREVENT, OR AT LEAST MINIMISE, THE RELEASE OF SEDIMENT INTO RECEIVING WATERS. ONLY THOSE MEASURES THAT WILL NOT CAUSE SAFETY AND PROPERTY FLOODING ISSUES SHALL BE EMPLOYED. SEDIMENT REMOVED FROM ROADWAYS MUST BE DISPOSED OF IN A LAWFUL MANNER THAT DOES NOT CAUSE ONGOING SOIL EROSION OR ENVIRONMENTAL HARM.
- 6. SEDIMENT REMOVED FROM SEDIMENT TRAPS AND PLACES OF SEDIMENT DEPOSITION MUST BE DISPOSED OF IN A LAWFUL MANNER THAT DOES NOT CAUSE ONGOING SOIL EROSION OR FNVIRONMENTAL HARM.
- 7. MAINTENANCE MOWING OF ALL ROAD SHOULDERS, TABLE DRAINS, BATTERS AND OTHER SURFACES LIKELY TO EXPERIENCE ACCELERATED SOIL EROSION MUST AIM TO LEAVE THE GRASS LENGTH NO SHORTER THAN 50mm WHERE REASONABLE AND PRACTICABLE.
- 8. MAINTENANCE MOWING MUST BE DONE IN A MANNER THAT WILL NOT DAMAGE THE PROFILE OF FORMED, SOFT EDGES, SUCH AS THE CREST OF EARTH EMBANKMENTS.

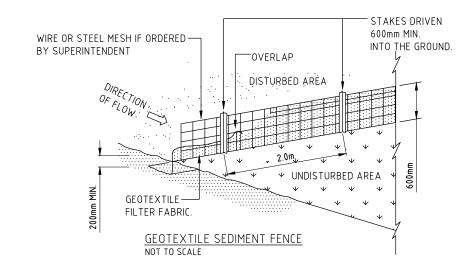
OTHER

- 1. THE CONTRACTOR IS TO TAKE ALL NECESSARY PRECAUTIONS TO CONTROL EROSION AND DOWNSTREAM SEDIMENTATION DURING ALL STAGES OF CONSTRUCTION INCLUDING THE MAINTENANCE PERIOD.
- 2. ALL SEDIMENT CONTROL DEVICES SHALL BE MONITORED, CLEANED AND/OR REPAIRED WHENEVER THE ACCUMULATED SEDIMENT REDUCES THE CAPACITY BY 30%.
- 3. THE EXTENT OF GRASSING SHALL BE DETERMINED BY THE SUPERINTENDENT AND SHALL BE SEEDED, AS SPECIFIED, WITHIN SEVEN DAYS OF FINAL TRIMMING.
- 4. EXTENT AND POSITION OF SILT FENCE CONTROL MEASURES TO BE DETERMINED ON SITE BY SUPERINTENDENT.
- 5. MEASURES SHOWN ON THIS DRAWING ARE MINIMUM REQUIREMENTS ONLY.
- 6. SCOUR PROTECTION AND SILT MANAGEMENT MEASURES TO BE PROVIDED AT STORMWATER OUTLET HEADWALLS.

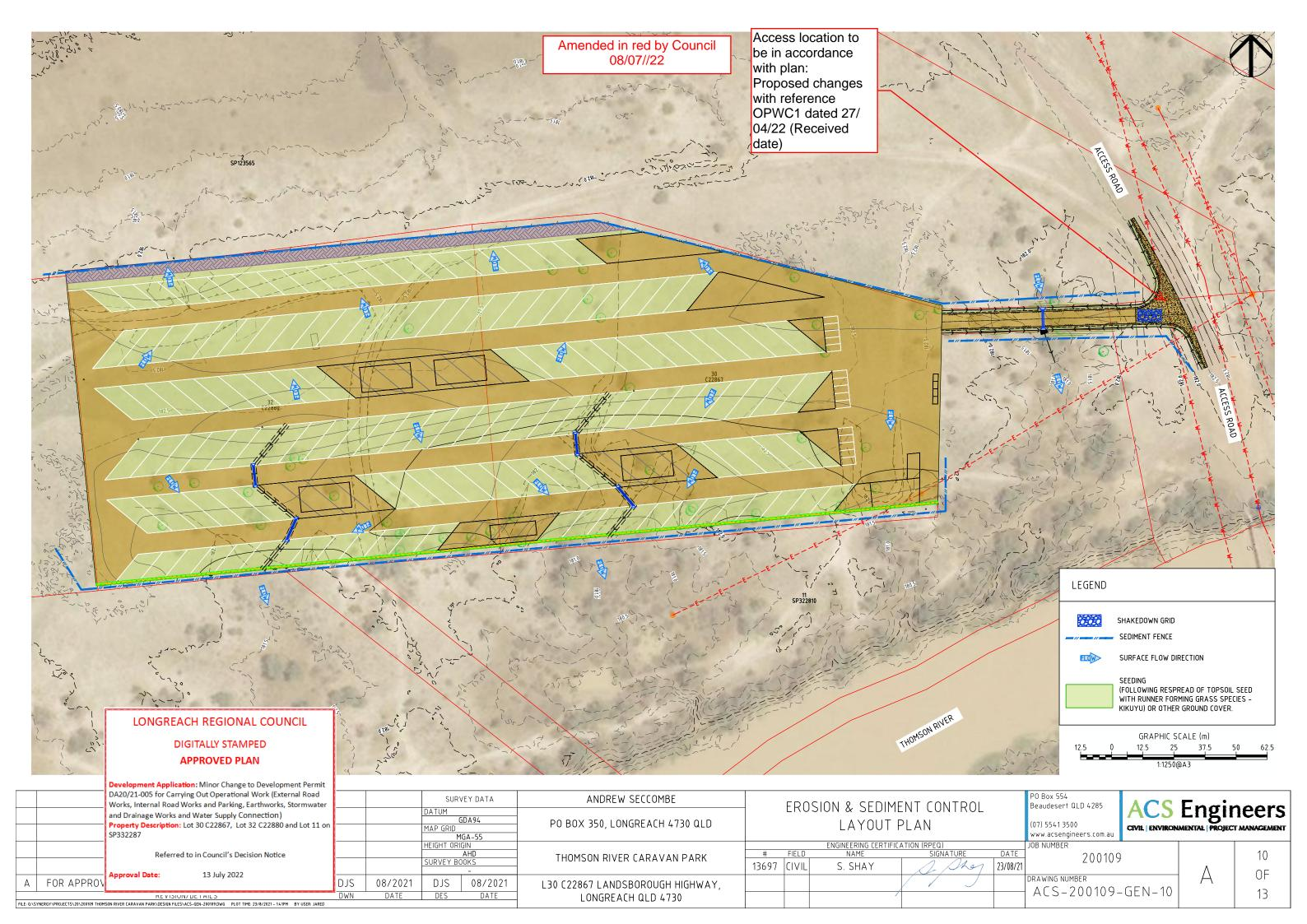
LONGREACH REGIONAL COUNCIL

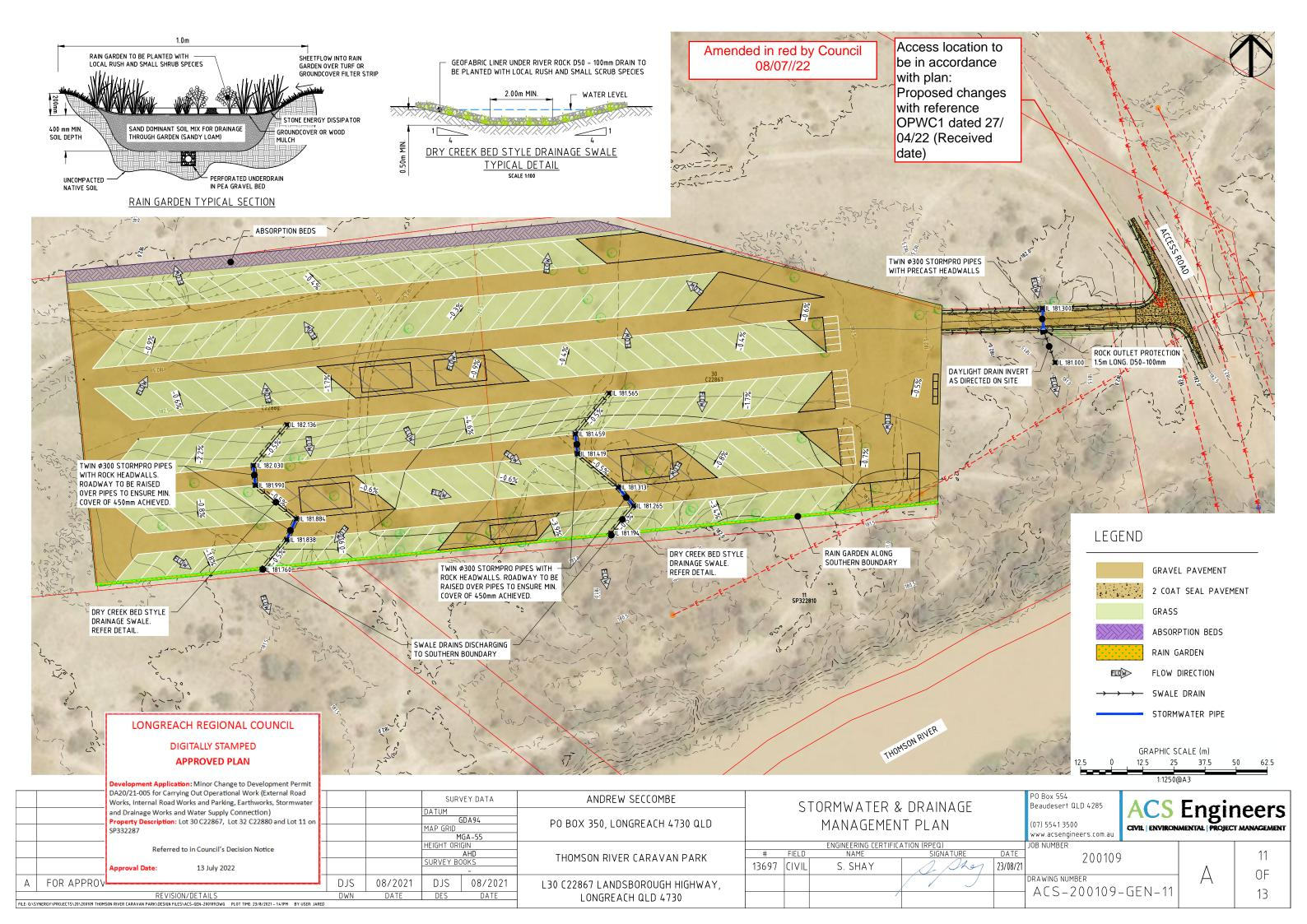
- 7. PROVISION TO BE MADE FOR DIRT/SAND REMOVAL FROM CONSTRUCTION VEHICLES PRIOR TO TRAVEL ON PUBLIC ROADS. METHOD TO BE APPROVED BY SUPERINTENDENT PRIOR TO COMMENCEMENT OF WORK.
- 8. ANY SILT OR SEDIMENT CAUSED BY CONSTRUCTION TRAFFIC ON EXISTING ROADS IS TO BE REMOVED DAILY.
- 9. THE CONTRACTOR SHALL IMPLEMENT EROSION AND SEDIMENT CONTROL PROCEDURES DURING CONSTRUCTION AND MAINTENANCE STAGES OF THE DEVELOPMENT AND SHALL TAKE ALL NECESSARY ACTIONS TO COMPLY WITH THE POLICY OBJECTIVES OF COUNCIL'S LOCAL PLANNING POLICY EROSION AND SEDIMENT CONTROL.
- 10. A SCHEDULE SHALL BE SUBMITTED FOR THE APPROVAL OF COUNCIL'S REPRESENTATIVE AT THE PRE-START MEETING FOR THE FIELD IMPLEMENTATION OF EROSION AND SEDIMENT CONTROL, DETAILING THE STAGES AT WHICH VARIOUS MANAGEMENT TECHNIQUES WOULD BE IN PLACE AND AUDITING PROCEDURES.
- 11. FINAL FORM OF SEDIMENT EROSION CONTROL TO BE DECIDED ON SITE BY THE SUPERINTENDENT.
- 12. THE CONTRACTOR IS TO ENSURE THAT NO SILT REACHES THE DOWNSTREAM WATER COURSE AND IS TO PROVIDE ADEQUATE PROTECTION TO PREVENT THIS OCCURRING.

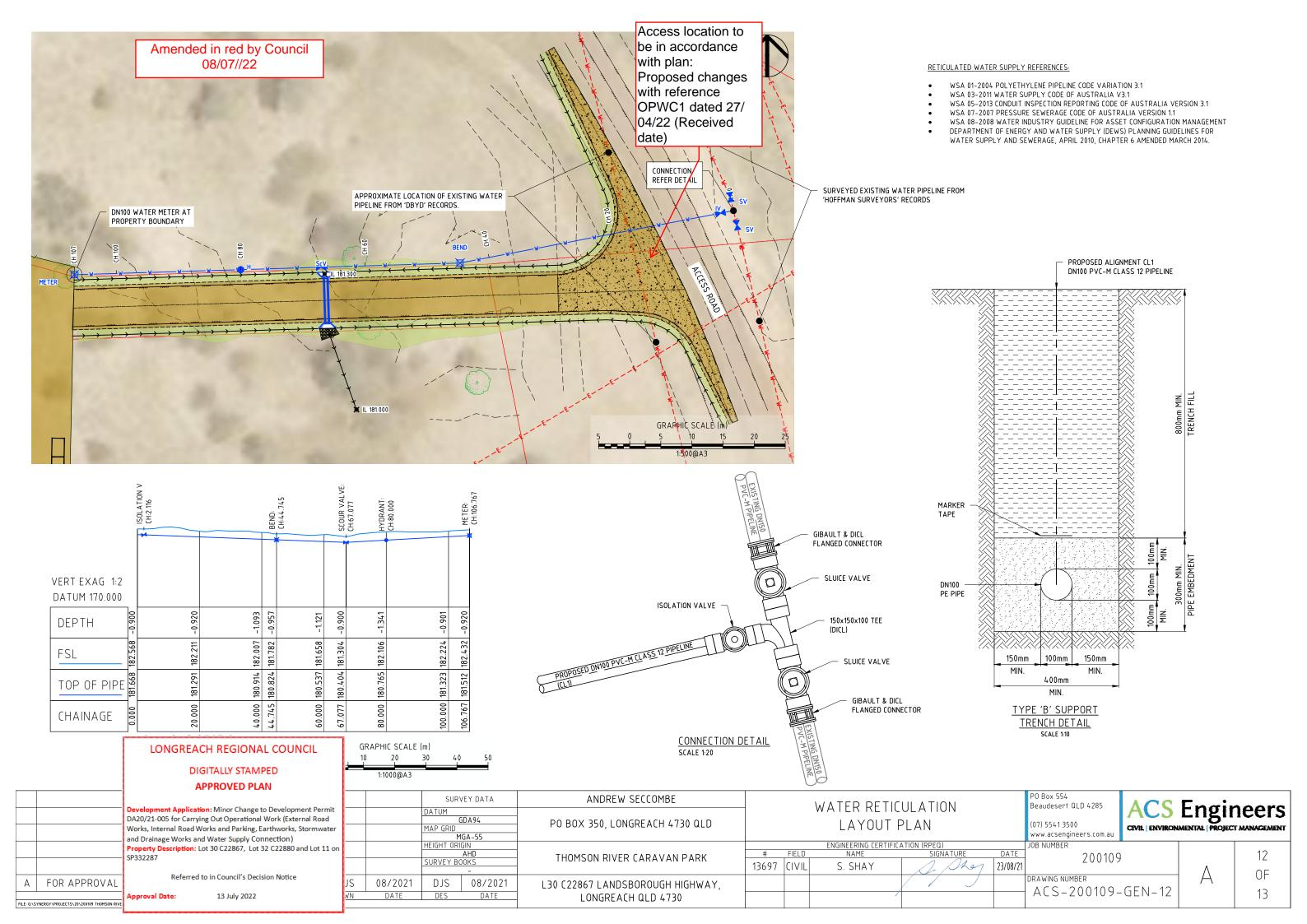


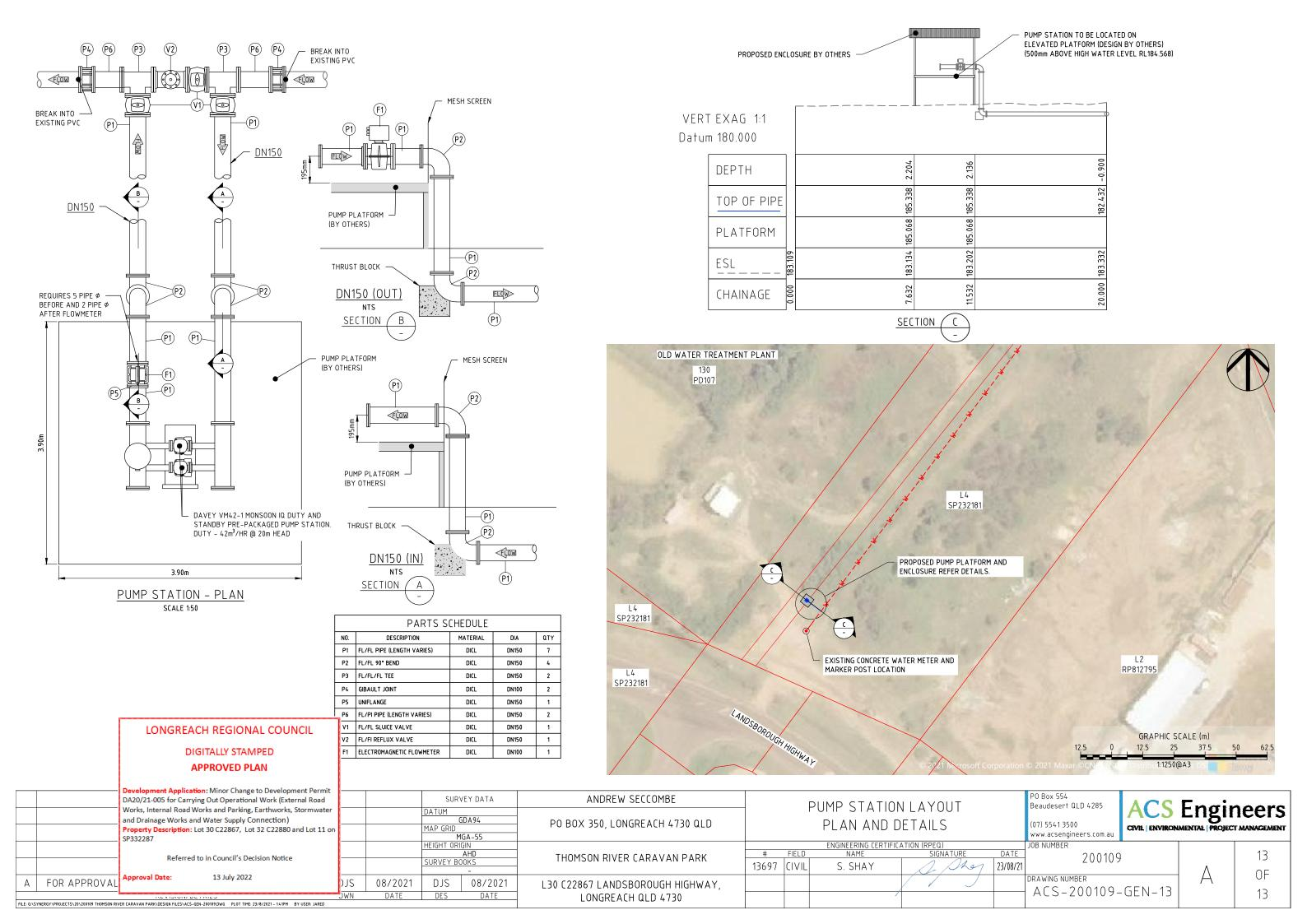


DIGITALLY STAMPED APPROVED PLAN nt Application: Minor Change to Development Permit DA20/21-005 for Carrying Out Operational Work (External Road ANDREW SECCOMBE P0 Box 554 SURVEY DATA Works, Internal Road Works and Parking, Earthworks, Stormwater **ACS** Engineers **EROSION & SEDIMENT CONTROL** Beaudesert QLD 4285 and Drainage Works and Water Supply Connection) GDA94 Property Description: Lot 30 C22867, Lot 32 C22880 and Lot 11 on PO BOX 350, LONGREACH 4730 QLD NOTES & DETAILS (07) 5541 3500 CEVIL | ENVIRONMENTAL | PROJECT MANAGEMENT SP332287 www.acsengineers.com.au MGA-55 HEIGHT ORIGIN ENGINEERING CERTIFICATION (RPEQ JOB NUMBER Referred to in Council's Decision Notice 09 THOMSON RIVER CARAVAN PARK 200109 13697 CIVIL S. SHAY 23/08/2 13 July 2022 OF FOR APPROVAL 08/2021 DJS 08/2021 L30 C22867 LANDSBOROUGH HIGHWAY. ACS-200109-GEN-09 13 REVISION/DETAILS LONGREACH QLD 4730 FILE: G:\SYNERGY\PROJECTS\20\200109 THOMSON RIVER CARAVAN PARK\DESIGN FILES\ACS-GEN-200109.DWG PLOT TIME: 23/8/2021 - 1:41PM BY USER: JARED









- 2. THE DRAWINGS ARE SCHEMATIC ONLY DO NOT SCALE OFF DRAWINGS
- 3. ALL DIMENSIONS RELEVANT TO SETTING OUT AND OFF-SITE WORK SHALL BE VERIFIED BY THE MAIN CONTRACTOR BEFORE CONSTRUCTION AND FABRICATION IS COMMENCED.
- 4. THE MAIN CONTRACTOR SHALL BY MEANS OF PROPS AND SHORING IF NECESSARY MAINTAIN THE STRUCTURE AND NEIGHBOURING STRUCTURES IN A STABLE CONDITION AT ALL TIMES SUCH THAT STRUCTURAL MEMBERS ARE NOT OVER-STRESSED. WHERE A DEMOLITION REPORT HAS BEEN PROVIDED, PROCEDURES ARE TO BE FOLLOWED STRICTLY.
- 5. ALL ITEMS REQUIRING ENGINEER APPROVAL REQUIRE WRITTEN APPROVAL FROM THE ENGINEER.
- 6. ALL DIMENSIONS ARE IN MILLIMETRES, UNLESS NOTED OTHERWISE.
- 7. ALL WORKMANSHIP & MATERIALS SHALL BE IN ACCORDANCE WITH THE REQUIREMENTS OF THE CURRENT EDITIONS OF THE AS CODES & THE BY-LAWS & ORDINANCES OF THE RELEVANT BUILDING STATE AUTHORITY.
- 8. PROPRIETARY ITEMS INCLUDING SHEETING, CLADDING, FLOORING AND CEILING SHALL BE INSTALLED IN STRICT ACCORDANCE WITH MANUFACTURER'S SPECIFICATION AND ITS DESIGN IS BEYOND THE SCOPE OF THIS CONTRACT.
- 9. THE MAIN CONTRACTOR SHALL, PRIOR TO COMMENCEMENT OF CONSTRUCTION, CONTACT THE ENGINEER FOR CLARIFICATION / REDESIGN WORK (IF ANY) WHERE;
- * THERE IS A DISCREPANCY BETWEEN THE STRUCTURAL DRAWINGS AND OTHER CONSULTANTS DRAWINGS,
- * THERE IS A DISCREPANCY BETWEEN THE DRAWINGS AND CONDITIONS ON SITE

AN INSTRUCTION WILL NOT CONSTITUTE A VARIATION UNLESS APPROVED IN WRITING BY THE ENGINEER.

- 10. POSITION OF EXISTING SERVICES IS GIVEN FOR GUIDANCE ONLY. LOCATIONS AND OR DEPTH MAY NOT BE ACCURATELY REPRESENTED, AND OTHER SERVICES MAY EXIST ON SITE. IT IS THE RESPONSIBILITY OF THE MAIN CONTRACTOR TO VERIFY THE POSITION OF ALL SERVICES PRIOR TO COMMENCING WORK. USE DIAL BEFORE YOU DIG SERVICE AND IF REQUIRED, EXCAVATE WITH CARE NOT TO DAMAGE ANY EXISTING SERVICE.
- 11. THE MAIN CONTRACTOR SHALL COORDINATE ALL SERVICES TO ENSURE THERE ARE NO CLASHES WITH STRUCTURAL ELEMENT LOCATIONS. THE MAIN CONTRACTOR SHALL LOCATE EXISTING SERVICES AND CONTACT ENGINEER FOR ADVICE IF CLASHES OCCUR.
- 12. STRUCTURAL CERTIFICATION OF BALUSTRADES AND HANDRAILS FOR COMPLIANCE WITH THE BUILDING CODE OF AUSTRALIA, AS 1170 AND LOCAL AUTHORITY REGULATIONS SHALL BE PROVIDED BY THE MAIN CONTRACTOR UNLESS OTHERWISE DETAILED ON THESE DRAWINGS.

INSPECTIONS AND CERTIFICATIONS

- ALL TIMING / NOTICE PERIODS ARE IN WORKING HOURS, BASED ON FIVE WORKING DAYS PER WEEK. WEEKENDS, AUSTRALIAN AND BRISBANE PUBLIC HOLIDAYS ARE EXCLUDED FOR IN ALL NOTICES.
- 2. THE MAIN CONTRACTOR IS TO DETERMINE THE REQUIREMENT FOR ENGINEERING INSPECTION OF VARIOUS STRUCTURAL ELEMENTS IN ACCORDANCE WITH THE CERTIFIER OR RELEVANT GOVERNMENT AUTHORITY. A MINIMUM OF 48 HOURS NOTICE IS REQUIRED FOR BOOKING INSPECTIONS OF STRUCTURAL ELEMENTS.
- 3. CERTIFICATION OF STRUCTURAL ELEMENTS WILL ONLY BE PROVIDED WHERE THE ENGINEER HAS INSPECTED AND PASSED THE ELEMENTS PRIOR TO THEIR BEING CONCEALED (E.G. BY SHEETING, POURING CONCRETE ETC.).
- 4. INSPECTION SHOULD BE CALLED FOR EACH ELEMENT DOCUMENTED AS PART OF THIS SET. MAIN CONTRACTOR TO ARRANGE DISCUSSION WITH THE ENGINEER FOR ANY CLARIFICATION PRIOR TO PROJECT COMMENCEMENT.
- 5. INSPECTION CAN BE ARRANGED ON REQUEST BY CONTACTING THE ENGINEER AT THE ADDRESS BELOW.

DESIGN ACTIONS

- 1. GENERAL IMPORTANCE LEVEL 2
- 2. COMBINATIONS OF ACTIONS FOR ULTIMATE AND SERVICEABILITY LIMIT STATES IN ACCORDANCE WITH AS 1170.0.
- 3. IMPOSED ACTIONS IN ACCORDANCE WITH AS 1170.1

Element	Uniformly Distributed	Concentrated	
	Load (KN)	Load (KN)	
External Slab	5.0	4.5	
Walkway Platform	4.0	4.5	
Stairs	4.0	4.5	
Screw Screen			
Compactor	7.0 (MAX. WET WEIGHT)		

4. WIND ACTIONS IN ACCORDANCE WITH AS 4055

a. REGION	:	В
b. SHIELDING	:	NS
c. TOPOGRAPHY	:	T0
d. TERRAIN CATEGORY	:	2
e. WIND CLASSIFICATION	:	N4

HEALTH AND SAFETY

- THE CONTRACTOR SHALL DEVELOP, IMPLEMENT AND ADMINISTER A WORKPLACE HEALTH AND SAFETY PROGRAM THAT
 WILL ENSURE THAT ALL CONSTRUCTION ACTIVITIES ARE PERFORMED TO THE RELEVANT WORKPLACE HEALTH AND
 SAFETY REQUIREMENTS AND OTHER RELEVANT STATUTORY REQUIREMENTS.
- 2. THE WORKPLACE HEALTH AND SAFETY PROGRAM MUST BE CO-ORDINATED WITH ADJOINING PROPERTY OWNERS AND ALL RELEVANT PARTIES AS NECESSARY TO ENSURE A SAFE BUILDING ENVIRONMENT AT ALL TIMES.

NOTATION

THE FOLLOWING NOTATION IS USED IN THE STRUCTURAL DOCUMENTATION;

- a. CRS CENTRES
- b. DIA DIAMETER
- c. HDG HOT DIPPED GALVANISED
- d. UNO UNLESS NOTED OTHERWISE
- e. NSOP NOT SHOWN ON PLAN

SITE PREPARATION

- 1. REFER TO THE ARCHITECTURAL DRAWINGS FOR THE SETOUT OF THE PROJECT.
- 2. SOIL CONDITIONS ARE UNKNOWN AS NO GEOTECHNICAL REPORT WAS PROVIDED TO THE ENGINEER
- 3. THE MAIN CONTRACTOR IS TO SAFELY LOCATE ANY EXISTING SERVICES WITHOUT DAMAGING THEM. ANY SUCH DAMAGE SHALL BE RECTIFIED AT THE MAIN CONTRACTOR'S EXPENSE. OBTAIN APPROVAL FOR THEIR REMOVAL, TEMPORARY SEALING OR PROTECTION AS APPLICABLE.

TEMPORARY WORKS

- 1. THE CONTRACTOR SHALL ALLOW FOR IN HIS PRICE ALL COSTS ASSOCIATED WITH THE DESIGN, SUPPLY, INSTALLATION AND REMOVAL OF ALL TEMPORARY BACK PROPPING, SAFETY SCREENS, SCAFFOLDING AND OTHER REQUIREMENTS OF THE CONSTRUCTION PROCESS. THE CONTRACTOR SHALL ENGAGE SUITABLY QUALIFIED ENGINEER REFERED TO AS 'CONTRACTOR'S ENGINEER'. TO DESIGN, INSPECT AND CERTIFY ALL TEMPORARY WORKS, AND DEMOLITION PLANS.
- 2. THE CONTRACTOR IS TO PROVIDE ALL TEMPORARY WORKS CONTRACTOR'S ENGINEERING DRAWINGS TO THE
- 3. IT IS THE CONTRACTOR'S RESPONSIBILITY TO ENSURE THE OVERALL STABILITY OF THE STRUCTURE WHILST UNDER CONSTRUCTION. THE CONTRACTOR SHALL OBTAIN ADVICE FROM THE CONTRACTOR'S ENGINEER.
- 4. ALL VERTICAL DISPLACEMENTS AND MOVEMENTS ARE TO BE LIMITED TO ENSURE THE STRUCTURE IS NOT SUBJECTED TO LOADS OR MOVEMENTS CAUSING STRUCTURAL DISTRESS TO ANY ELEMENT WHILE THE STRUCTURE IS BEING TEMPORABILY SUPPORTED

EXCAVATIONS

- 1. ALL EARTHWORKS TO BE IN ACCORDANCE WITH AS 3798.
- 2. THE MAIN CONTRACTOR IS TO ENSURE STABILITY OF ALL EXCAVATIONS AND EXISTING STRUCTURES DURING CONSTRUCTION. EXCAVATIONS DRAWN BEHIND ELEMENTS ARE INDICATIVE ONLY. IT IS THE MAIN CONTRACTOR'S RESPONSIBILITY TO ASSESS ENCOUNTERED GROUND CONDITIONS AND BATTER EXCAVATIONS TO MAINTAIN STABILITY.
- 3. WHERE EXCAVATION WORK IS TO BE CARRIED OUT ADJACENT TO EXISTING FOOTINGS THE EXACT LEVEL OF THE UNDERSIDE OF THE FOOTINGS SHALL BE OBTAINED BY TEST PITS PRIOR TO EXCAVATION. UNDERPINNING AND SHORING OF THE STRUCTURE SHALL BE CARRIED OUT AS DETAILED AND THE EXISTING STRUCTURE SHALL BE MAINTAINED IN A STABLE UNDAMAGED CONDITION, IN CONSULTATION WITH GEOTECHNICAL ENGINEER OR CONTRACTORS ENGINEER.
- 4. ALL TOPSOIL IS TO BE STRIPPED FROM THE FOOTING LOCATIONS PRIOR TO COMMENCEMENT OF CONSTRUCTION
- 5. EARTHWORKS RESULTING IN BATTERS OR EMBANKMENTS MUST COMPLY WITH THE NATIONAL CONSTRUCTION CODE AND BUILDING CODE OF AUSTRALIA PART 3.1.1.

EXCLUSIONS NOTES

- 1. THE STRUCTURAL PACKAGE DOES NOT INCLUDE THE FOLLOWING ITEMS UNLESS NOTED OTHERWISE:
 - a. DESIGN AND CONSTRUCT ITEMS INCLUDING (BUT NOT LIMITED TO) TRUSSES, TRUSS JOISTS, PILES, SCREW PIERS, LIGHT GAUGE WALL FRAMING, SUSPENDED CEILINGS.
 - b. TILT PANEL LIFTING, TRANSPORT, HANDLING, ERECTION AND WORKPLACE HEALTH AND SAFETY DESIGN.
 - c. STAIRS, STRINGERS, TREADS, BALUSTRADES, HANDRAILS.
- d. AWNINGS, SUNHOODS
- e. GLAZING.
- f. FENCES AND GATES
- g. POOLS.
- h. TERMITE PROTECTION
- i. FIRE SEPARATION, PACKING, LININGS AND SEALANTS.
- j. WATERPROOFING, FLASHING, TANKING AND DRAINAGE.
- k. WORKSHOP DRAWINGS FOR STEEL OR TILT PANELS.
- I. AS CONSTRUCTED DRAWINGS.
- 2. THE MAIN CONTRACTOR IS TO ARRANGE FOR THE DESIGN, CONSTRUCTION, INSTALLATION AND CERTIFICATION OF THESE ITEMS PRIOR TO CONSTRUCTION.

FOOTINGS AND BORED PIER NOTES

- 1. THE MAIN CONTRACTOR WILL HIRE A GEOTECHNICAL ENGINEER ON HIS OWN EXPENSE TO CONFIRM THE VALUES OF BEARING CAPCITIES AS MENTIONED ON THE STRUCTURAL DRAWINGS FOR ALL SLABS, RETAINING WALLS, POOL SLAB, PIERS AND FOOTINGS.
- 2. FOOTINGS SHALL BE PLACED CENTRALLY UNDER WALLS & COLUMNS UNLESS NOTED OTHERWISE.
- 3. THE FOOTING DETAILS SHOWN ARE FOR THE SITE CLASSIFICATION STIPULATED. WHILST EVERY CARE HAS BEEN TAKEN TO VERIFY THAT THE INFORMATION SHOWN IS CORRECT, STRUCTURAL ENGINEERING AND CERTIFICATION SERVICES TAKES NO RESPONSIBILITY FOR VARIATIONS WHICH MAY OCCUR DUE TO VARIATIONS IN SITE CONDITIONS.
- 4. TOP SOIL CONTAINING GRASS ROOTS OR OTHER ORGANIC MATERIAL SHALL BE REMOVED FROM THE AREA ON WHICH THE SLAB IS TO REST, INCLUDING BASE OF FOUNDATIONS AND PIERS. DEWATER ALL FOOTINGS. ALL CONCRETE TO FOOTINGS WILL BE VIBRATED.
- 5. A 50mm MINIMUM BLINDING LAYER SHOULD BE APPLIED TO THE BASE OF ALL FOUNDATIONS IMMEDIATELY AFTER VERIFICATION OF THE BEARING CAPACITY BY THE GEOTECHNICAL ENGINEER. WHERE THE FOUNDING MATERIAL IS DEEPER THAN REQUIRED FOR THE FOOTING THE EXCAVATION IS TO BE BACKFILLED WITH A WEAK MIX CONCRETE (N10) TO THE UNDERSIDE OF THE FOOTING TO FOUND INTO THE APPROVED FOUNDING MATERIAL.
- 6. IF ANY FOOTING IS LOCATED SUCH THAT A LINE DRAWN AT 45 DEGREES (FOR CLAY & 30 DEGREES FOR SAND) FROM ITS BASE INTERSECTS A PRIVATE SERVICE TRENCH, THEN PIERS ARE REQUIRED. REFER TO THE PRIVATE TRENCH SERVICE DETAIL FOR EXAMPLE.
- 7. FOR SATISFACTORY RESULTS, CONCRETE MUST BE CURED FOR AT LEAST 7 DAYS. CURING MAY BE ACHIEVED BY KEEPING THE CONCRETE MOIST, BY APPLYING A CURING MEMBRANE, OR BY COVERING THE CONCRETE WITH A MOISTURE BADDIED.
- 8. ADDITIONAL FOUNDATION PIERS AND REINFORCING WILL BE REQUIRED WHERE FOUNDING MATERIAL IS LOOSENED BY EXCAVATIONS FOR SERVICES OR CONSTRUCTED ADJACENT TO FILL BATTERS OR TRENCHES FOR SERVICES.
- UNLESS APPROVED BY STRUCTURAL ENGINEER, EXCAVATIONS SHALL NOT EXTEND BELOW A LINE DIPPING AT 45 DEGREES AND AWAY FROM THE NEAREST UNDERSIDE CORNER OF ANY FOOTING.
- 10. DOCUMENTED PIERS AS SHOWN ON DRAWINGS ARE AS PER SOIL CLASSIFICATION IDENTIFIED IN GEOTECHNICAL REPORT. DEPENDING ON ACTUAL SITE CONDITIONS ENCOUNTERED AFTER EXCAVATION, ADDITIONAL PIERS MAY BE REQUIRED FOR ADEQUATE FOUNDING.
- 11. THE MAIN CONTRACTOR SHALL AT ALL TIMES DURING BORED PIER CONSTRUCTION HAVE A SUITABLE WATER PUMP ON SITE. PROVIDE TEMPORARY LINERS WHERE REQUIRED BY SITE CONDITIONS TO PREVENT WATER INGRESS AND COLLAPSE.
- 12. POSITIONAL TOLERANCE OF BORED PIERS +/- 75 mm.

NOTES:

A ISSUED FOR APPROVAL NM 19-08-21
REV: DESCRIPTION: BY: DATE:
STATUS:

APPROVAL

LONGREACH REGIONAL COUNCIL

DIGITALLY STAMPED

APPROVED PLAN

Address and RP Description: Landsborough Highway, Lon-

Referred to in Council's Decision Notice

18 November 2021 DA 21/22-005

greach (Lot 30 C22867 and Lot 32 C22880)

ply Connection).

Approval Date:

pplication Number:

Development Application: Development Permit for Operatior al Works (External Road Works, Internal Road Works and Park ing, Earthworks, Stormwater and Drainage Works, Water Sup-



Structural Engineering & Certification Services Level 1, Suite 3, 2036 Logan Road Upper Mount Gravatt, QLD, 4122 contact: (07)3846 2136 enquire@structuralconsulting.com.au

www.structuralconsulting.com.au

DESIGNER:

ACS ENGINEERS

THOMSON RIVER CARAVAN PARK
LANDSBOROUGH HWY, LONGREACH

TITLE: CONSTRUCTION NOTES
SHEET 1

SCALE AT A3: | DATE: | DRAWN: | CHECKED:

- 2. ALL CONCRETE TO BE IN ACCORDANCE WITH AS 1379.
- 3. CONCRETE TO BE NORMAL CLASS CONCRETE WITH STRENGTH GRADE AND COVER TO REINFORCEMENT FOR PARTICULAR ELEMENTS AS SHOWN ON PLANS.
- 4. ALL NORMAL CLASS CONCRETE TO HAVE THE FOLLOWING BASIC PARAMETERS UNLESS NOTED OTHERWISE;
 - a. SLUMP AT POINT OF ACCEPTANCE MAIN CONTRACTOR TO SELECT SLUMP TO SUIT CONSTRUCTION REQUIREMENTS AS ONE OF 70 mm, 80 mm, 90 mm, 100 mm, 110 mm, or 120 mm.
 - * MAXIMUM NOMINAL SIZE OF AGGREGATE 20 mm.
 - b. SUPPLIER TO SAMPLE TEST AND ASSESS CONCRETE COMPLIANCE IN ACCORDANCE WITH PROJECT ASSESSMENT OF
- c. NO AIR ENTRAINMENT.
- 5. ALL CONCRETE TO BE VIBRATED USING HIGH FREQUENCY VIBRATORS IN ACCORDANCE WITH AUSTRALIAN STANDARDS AND INDUSTRY BEST PRACTICE.
- 6. ALL CONCRETE SURFACES ARE TO BE CURED FOR SEVEN DAYS AFTER CASTING USING A PROPRIETARY LIQUID MEMBRANE CURING COMPOUND THAT CONFORMS TO AS 3799 AND IS COMPATIBLE WITH THE SPECIFIED FINISHES. CURING TO COMMENCE AS SOON AS PRACTICABLE BUT NOT MORE THAN 3 HOURS AFTER COMPLETION OF THE FINISHING OPERATIONS. THE SIDES OF SLABS / BEAMS / PANELS EXPOSED BY THE REMOVAL OF FORMS SHALL BE CURED IN ACCORDANCE WITH THE ABOVE.
- 7. ALL CONCRETE TO BE SAMPLED AND TESTED IN ACCORDANCE WITH AS 1012.1. THE FREQUENCY OF SAMPLING AND TESTING IS TO BE IN ACCORDANCE WITH AS 1379.
- 8 CONCRETE FINISH TO BE BROOM FINISH
- 9. SLAB SURFACE IN ACCORDANCE WITH NATSPEC (I.E. MAXIMUM DEVIATION FROM A 3m STRAIGHT EDGE IS 3mm).
- 10. THE LISTED SIZE OF CONCRETE ELEMENTS IS THE BARE MINUMUM STRUCTURAL REQUIREMENTAND DOES NOT INCLUDE THICKNESS OF APPLIED FINISHES. PROVIDE CHAMFERS, FILLETS, REGLETS AND DRIP GROOVES AS SHOWN ON THE STRUCTURAL AND ARCHITECTURAL DRAWINGS.
- 11. DO NOT MAKE ANY PENETRATIONS OR CHASES OR EMBED ANY ITEMS OTHER THAN THOSE SHOWN IN THE STRUCTURAL DRAWINGS WITHOUT PRIOR APPROVAL OF THE ENGINEER
- 12 CONDUITS IN SLARS TO BE MAXIMUM 25 mm DIAMETER LOCATED IN CENTRE OF SLAR WITH MINIMUM 500 mm SPACING BETWEEN CONDUITS. IF LARGER AND/OR MORE CONDUITS REQUIRED, CONTACT ENGINEER WITH DETAILS PRIOR TO CONSTRUCTION FOR POSSIBLE RE-DESIGN AND APPROVAL OF REVISED ALLOWABLE CONDUITS
- 13. FORM CONSTRUCTION JOINTS ONLY WHERE APPROVED BY THE ENGINEER PRIOR TO CONSTRUCTION. CONTACT ENGINEER FOR REVISING ANY LOCATIONS TO SUIT CONSTRUCTIONS REQUIREMENTS.
- 14. THE FACE OF ALL CONCRETE AGAINST WHICH NEW CONCRETE IS TO BE CAST SHALL BE CAST VERTICAL OR HORIZONTAL AND BE THOROUGHLY SCABBLED. UNO
- 15. PROVIDE DEFLECTION HEADS CAPABLE OF +/- 25 mm MOVEMENT TO ALL GLAZING BENEATH SUSPENDED SLABS.

CONNECTION NOTES

- 1. ALL BOLTS, NUTS AND WASHERS TO BE IN ACCORDANCE WITH AS 1110, AS 1111, AS 1112 AND AS 1252 AS APPROPRIATE, x ALL WELDS TO BE IN ACCORDANCE WITH AS 1554.
- 2. USE PRE-QUALIFIED WELDING PROCEDURES AND QUALIFIED PERSONNEL IN ACCORDANCE WITH AS 1554
- 3. VISUALLY INSPECT ALL WELDS FOR COMPLIANCE.
- 4. ALL POST INSTALLED OR CAST-IN FASTENINGS TO BE IN ACCORDANCE WITH AS5216.

STEELWORK NOTES

- 1. ALL WORKMANSHIP AND MATERIALS SHALL BE IN ACCORDANCE WITH AS 1163, AS 1594, AS 3678, AS 3679, AS 4100 AND AS 4600 AS APPROPRIATE.
- 3. IN ACCORDANCE WITH AS 4680 HOT DIP GALVANISE THE FOLLOWING ITEMS: 0 EXTERNALLY EXPOSED STEELWORK (MINIMUM ZINC COATING THICKNESS TO BE 600gm/m²
- 4. PROVIDE DRAINAGE HOLES FOR HOT DIP WHERE EXPOSED.
- 5. CHECK ALL DIMENSIONS ON SITE PRIOR TO FABRICATION OF STEELWORK.
- 6. STEEL GRADES AS PER AS 3679 TO BE AS FOLLOWS UNLESS NOTED OTHERWISE
 - a. HOT ROLLED SECTIONS: GRADE 300 PLUS
 - b. WELDED SECTIONS: GRADE 300
 - c. ANGLE SECTIONS: GRADE 300 PLUS
 - d. RHS AND SHS SECTIONS: GRADE C350
 - e. CHS SECTIONS: UP TO 165.1 DIA GRADE C250 OVER 165.1 DIA GRADE C350
 - f. FLATS AND PLATES: GRADE 250
- g. PURLINS AND GIRTS: GRADE 450
- 7. ALL PLATES TO BE 10 MM PLATE UNLESS NOTED OTHERWISE.
- 8. ALL BOLTS BETWEEN STEEL MEMBERS TO BE M20 8.8/S UNLESS NOTED OTHERWISE:
- 9. ALL EXTERIOR BOLTS, NUTS AND WASHERS TO BE STAINLESS STEEL U.N.O.
- 10. THE NOMINAL DIAMETER OF A COMPLETED HOLE OTHER THAT A HOLE IN A BASE PLATE SHALL BE 2mm LARGER THAN THE NOMINAL BOLT DIAMETER FOR A BOLT NOT EXCEEDING 24mm IN DIAMETER AND NOT MORE THAN 3mm LARGER FOR A BOLT OF GREATER DIAMETER.
- 11. FOR A HOLE IN A BASE PLATE, THE HOLE DIAMETER SHALL BE NOT MORE THAN 6mm GREATER THAN THE ANCHOR BOLT DIAMETER. A SPECIAL PLATE WASHER OF MINIMUM THICKNESS 4mm SHALL BE USED UNDER THE NUT IF THE HOLE DIAMETER IS 3mm OR MORE LARGER THAN THE BOLTS DIAMETER. THE PLATE WASHER SHALL COMPLETELY COVER THE HOLE SUCH THAT THE MINIMUM DISTANCE FROM THE EDGE OF THE HOLE TO THE EDGE OF THE PLATE WASHER SHALL BE 0.5 TIMES THE HOLE DIAMETER.
- 12. OXY CUT OR OVERSIZE HOLES SHALL BE FULLY COVERED WITH A PLATE WITH MINIMUM THICKNESS AS PER THE MEMBER WHICH IS OVER CUT (AND MINIMUM OF 8 mm thick) AND FULLY SITE WELDED ALL ROUND.
- 13. ALL WELDS TO BE AS FOLLOWS UNLESS NOTED OTHERWISE:
- 14. STRUCTURAL PURPOSE (SP).
 - a. 6mm CONTINUOUS FILLET WELD (CFW) (3mm mig for light gauge sections).
 - b. WELD ELECTRODES FOR FILLET WELDS TO BE E48XX / W50X
- 16. SEAL ALL HOLLOW SECTIONS WITH 4mm plate, 4mm seal weld.
- 17. DO NOT MAKE ANY PENETRATIONS OR CUTS OTHER THAN THOSE SHOWN IN THE DRAWINGS WITHOUT PRIOR APPROVAL OF THE ENGINEER
- 18. FABRICATOR IS TO PROVIDE THE ENGINEER WITH 3 COPIES OF WORKSHOP DRAWINGS FOR INSPECTION BEFORE COMMENCEMENT OF FABRICATION. FABRICATOR IS TO ALLOW 10 WORKING DAYS FOR REVIEW OF DRAWINGS.

LONGREACH REGIONAL COUNCIL

DIGITALLY STAMPED APPROVED PLAN

ment Application: Minor Change to Development Permit DA20/21-005 for Carrying Out Operational Work (External Road Works, Internal Road Works and Parking, Earthworks, Stormwater and Drainage Works and Water Supply Connection) Property Description: Lot 30 C22867, Lot 32 C22880 and Lot 11 or SP332287

Referred to in Council's Decision Notice

Approval Date:

13 July 2022

NOTES:

Α	ISSUED FOR APPROVAL	NM	19-08-21
REV:	DESCRIPTION:	BY:	DATE:
STATI	IS:		

APPROVAL



Structural Engineering & Certification Services Level 1, Suite 3, 2036 Logan Road Upper Mount Gravatt, QLD, 4122 contact: (07)3846 2136 enquire@structuralconsulting.com.au

www.structuralconsulting.com.au

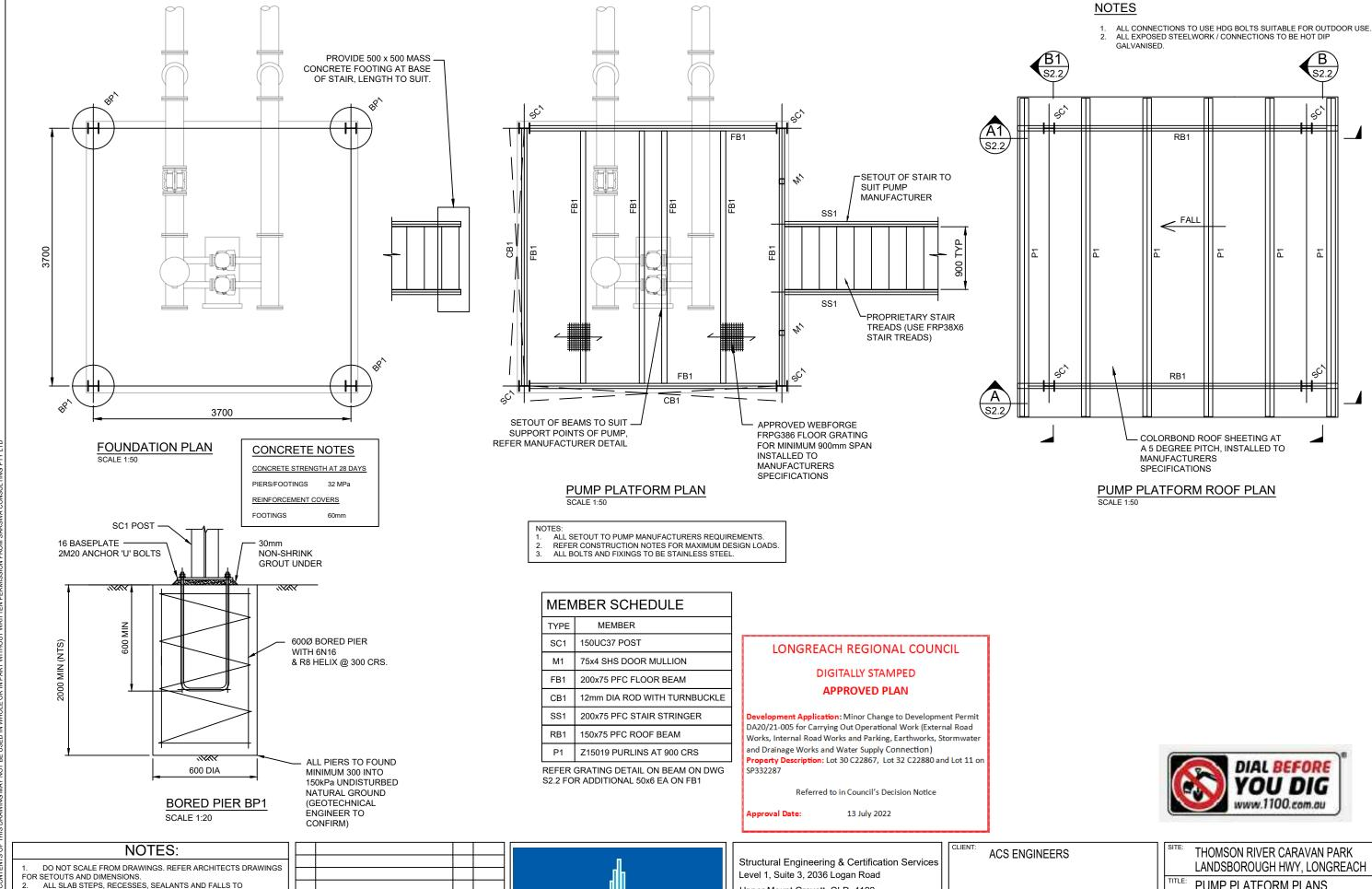
DESIGNER:		

ACS ENGINEERS

THOMSON RIVER CARAVAN PARK LANDSBOROUGH HWY, LONGREACH **CONSTRUCTION NOTES** SHEET 2

JUNE 21 N.M. N/A

V S VISION 2130 S1.2

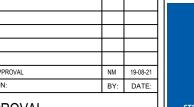


S2.2/

7

- ARCHITECTS DETAILS
 3. REFER \$1.0... SERIES DRAWINGS FOR GENERAL CONSTRUCTION
- BUILDER TO PHYSICALLY MEASURE ALL DIMENSIONS ON SITE PRIOR TO COMMENCING ANY WORKS. ANY DISCREPANCIES TO BE BROUGHT TO SECS ATTENTION AND SEEK ADVISE.

Α	ISSUED FOR APPROVAL	NM	19-08-21			
REV:	DESCRIPTION:	BY:	DATE:			
STATUS: APPROVAL						





Upper Mount Gravatt, QLD, 4122

contact: (07)3846 2136 enquire@structuralconsulting.com.au www.structuralconsulting.com.au

CLIENT:	ACS ENGINEERS
DESIGNER	:

THOMSON RIVER CARAVAN PARK LANDSBOROUGH HWY, LONGREACH

PUMP PLATFORM PLANS

SCALE AT A3:	DATE:	DRAWN:	CHECKED:
1:50,20	JUNE 21	N.M.	V.S.
PROJECT NO:	SHEET NO:		REVISION:
2130	S2	Α	

