Proposed Site Plan - Shed

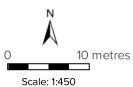
149 Ibis Street, Longreach (Lot 2 on SP167153)







Legend located on next page



Printed at: A3 Print date: 30/7/2020

Datum: Geocentric Datum of Australia 1994 Projection: Web Mercator EPSG 102100

For more information, visit https://qldglobe.information.qld.gov.au/help-info/Contact-us.html

Includes material © State of Queensland 2020. You are responsible for ensuring that the map is suitable for your purposes. The State of Queensland makes no representation or warranties in relation to the map contents and disclaims all liability.

Imagery includes material © CNES reproduced under license from Airbus DS, all rights reserved © 21AT © Earth-i, all rights reserved, 2019



Proposed Site Plan - Shed

149 Ibis Street, Longreach (Lot 2 on SP167153)



Natural parcel boundary	Railway
	-
Land parcel	
Parcel	
Easement parcel	
Strata parcel	
Volumetric parcel	
Land parcel label	
Road Crossing	
- Bridge	
Tunnel	
Road	
Highway	
■ Main ■ Local	
Private	

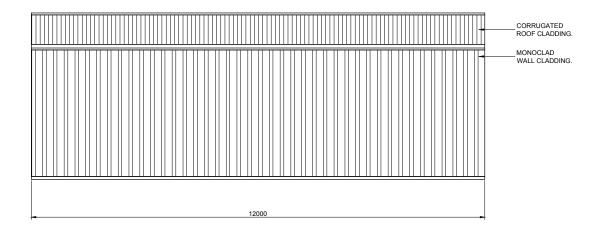


Attribution

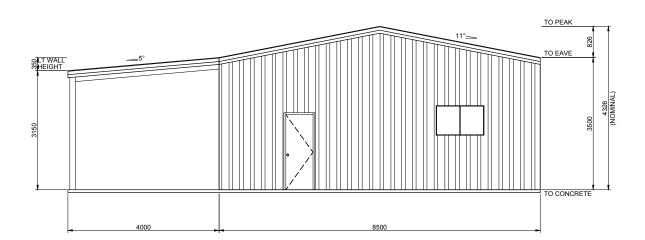
Includes material ${}^{\bigcirc}$ The State of Queensland, ${}^{\bigcirc}$ 21AT ${}^{\bigcirc}$ Earth-i, all rights reserved, 2020

- © State of Queensland (Department of Natural Resources, Mines and Energy) 2018
- © State of Queensland (Department of Natural Resources, Mines and Energy) 2020
- © State of Queensland (Department of Natural Resources and Mines), 2016

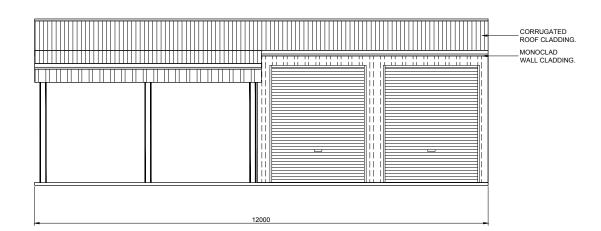
The design and detail shown on these drawings are applicable to this project only and may not be reproduced in whole or any part or be used for any other purpose without the written permission of FBHS (Aust) Pty Limited with whom copyright resides. The local distributor you are dealing with is an authorised independent distributor of Fair Dinkum Sheds' products and enters into agreements with its customers on its own behalf and not as an agent of Fair Dinkum Sheds.







ENDWALL EXTERIOR ELEVATION



SIDEWALL EXTERIOR ELEVATION SCALE: 1 = 100

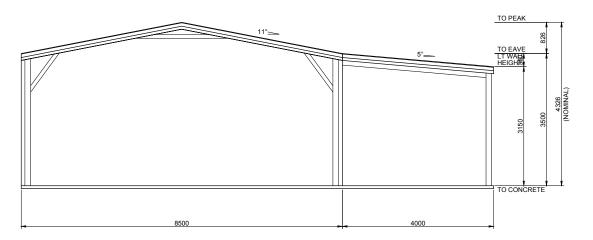
LONGREACH REGIONAL COUNCIL

DIGITALLY STAMPED APPROVED PLAN

Development Application: Development Permit for Building Work assessable against the Planning Scheme (domestic shed exceeding 120m²) Lot: Lot 2 on SP167153

Referred to in Council's Decision Notice

20 August 2020 Approval Date: DA 20/21-002 Application Number:



3 ENDWALL EXTERIOR ELEVATION

BUILDING COLOURS	
WALL	CLASSIC CREAM
ROOF	ZINCALUME
ROLLER DOOR	DEEP OCEAN
P.A. DOOR	DEEP OCEAN
WINDOW	DEEP OCEAN
DOWNPIPE	CLASSIC CREAM
GUTTER	DEEP OCEAN
CORNER FLASHING	CLASSIC CREAM
BARGE FLASHING	DEEP OCEAN
OPENING FLASHING	CLASSIC CREAM

LONGREACH BOLTED SHEDS 07 4982 4057 SAM SHEEDY STEEL BUILDING BY 0 FOR FDS TM <u></u> 149 IBIS STREET LONGREACH S





Civil & Structural Engineers 50 Punari Street

Currajong, Qld 4812 Fax: 07 4725 5850

Registered on the NPER in the areas of practice of Civil & Structural National Professional Engineers Register

Mr Timothy Roy Messer BE MIEAust RPEQ

Registered Professional Engineer 2558980



Email: design@nceng.com.au ABN 341 008 173 56

stered Chartered Professional Engineer stered Professional Engineer (Civil & Structural) QLD stered Certifying Engineer (Structural) N.T. stered Engineer - (Civil) VTAS

Regn. No. 2558980 Regn. No. 9985 Regn. No. 116373ES Regn. No. EC36692 Regn. No. CC5648M