

## LONGREACH REGIONAL COUNCIL

#### DIGITALLY STAMPED

#### APPROVED PLAN

**Development Application**: Development Permit for Material Change of Use for *Tourist Park* **Lot**: Lot 162 on CP851193

Referred to in Council's Decision Notice

Approval Date: 16 May 2019
Application Number: DA18/19-48



0 50 100 150 m SCALE 1:5000 AT ORIGINAL SIZE



24 Marine Terrace Fremantle 6160
PO Box 324 South Fremantle 6162
E info@openhousegroup.com.au
W www.openhousegroup.com.au
T +61 8 9193 8000 F +61 8 9192 2601

REVISION SCHEDULE			PROJECT:	
REV.	DATE	DESCRIPTION	PROPOSED ECO RE	
Α	16.07.18	FOR REVIEW	ADDRESS:	
В	02.04.19	GENERAL REVISION	L162 MUTTABURR	
			DRAWN FOR: ECO STRUCUTRES CLIENT: DM and TM Neal	

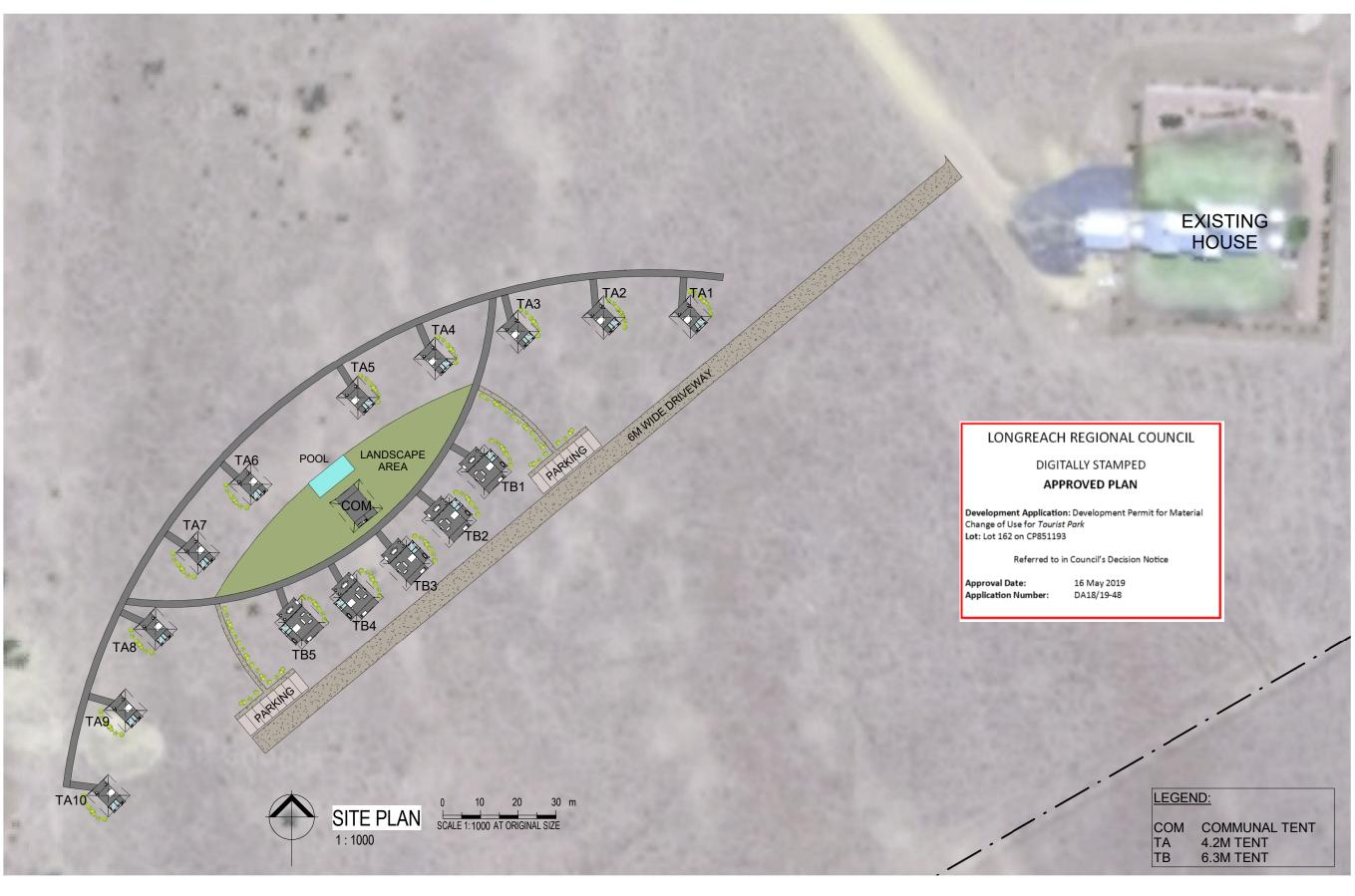
PROJECT: PROPOSED ECO RETREAT	
ADDRESS: L162 MUTTABURRA RD, LONGREACH. QLD	
DRAWN FOR: ECO STRUCUTRES AUSTRALIA	

1.	THIS DRAWING IS COPYRIGHT PROTECTED AND REMAINS THE PROPERTY OF OPENHOUSE DESIGN (ABN 74 148 215 070) AND
	SHALL NOT BE USED FOR ANY OTHER PURPOSE THAN ORIGINALLY INTENDED.
2.	READ FIGURED DIMENSIONS IN PREFERENCE TO SCALE ALL DIMENSIONS IN mm U.O.N.
3.	BUILDER TO CHECK AND CONFIRM ALL MEASUREMENTS, LEVELS & DETAILS PRIOR TO THE COMMENCEMENT OF ANY WORK
	OR FINANCIAL COMMITMENT. BUILDER TO CHECK AND CONFIRM MEASUREMENTS OF EXISTING BUILDING.
4.	THIS DRAWING TO BE READ IN CONJUNCTION WITH ALL BUILDING DESIGN DRAWINGS, ARCHITECTURAL NATSPEC
	SPECIFICATION, ALL CONSULTANTS DRAWINGS AND SPECIFICATIONS & MANUFACTURERS SPECIFICATION.

- ۱	+.	THIS DRAWING TO BE READ IN CONJUNCTION WITH ALL BUILDING DESIGN DRAWINGS, ARCHITECTURAL NATSPEC
		SPECIFICATION, ALL CONSULTANTS DRAWINGS AND SPECIFICATIONS & MANUFACTURERS SPECIFICATION.
5	5.	ALL WORKMANSHIP AND MATERIALS TO BE IN ACCORDANCE WITH THE MOST CURRENT BUILDING REGULATIONS, S.A.F
		CODES AND AUSTRALIA STANDARDS.

ъ.	CONCEPTS SHOWN ARE SUBJECT TO RELEVANT AUTHORITY APPROVALS.
7.	FURNITURE, FIXTURE & LANDSCAPING FOR ILLUSTRATIVE PURPOSES ONLY.
Q	3D IMAGES FOR ILLUSTRATIVE PURPOSES ONLY

	CONCEPT DESIGN				
DRAWN WH	SCALE @ A3	LE @ A3 DATE 2/04/2019 3:39:20 PM			
PROJECT NO. 8	PROJECT NO. 8-0049				
DRAWING L	DRAWING LOCATION PLAN				
DRAWING NO.	SK01	REVISION R			





24 Marine Terrace Fremantle 6160 PO Box 324 South Fremantle 6162 E info@openhousegroup.com.au W www.openhousegroup.com.au T+61 8 9193 8000 F+61 8 9192 2601

REVISION SCHEDULE DESCRIPTION REV. DATE A 16.07.18 FOR REVIEW B 02.04.19 GENERAL REVISION

PROJECT: PROPOSED ECO RETREAT

ADDRESS: L162 MUTTABURRA RD, LONGREACH. QLD

DRAWN FOR: ECO STRUCUTRES AUSTRALIA CLIENT: DM and TM Neal

- THIS DRAWING IS COPYRIGHT PROTECTED AND REMAINS THE PROPERTY OF OPENHOUSE DESIGN (ABN 74 148 215 070) AND SHALL NOT BE USED FOR ANY OTHER PURPOSE THAN ORIGINALLY INTENDED.
   READ FIGURED DIMENSIONS IN PREFERENCE TO SCALE ALL DIMENSIONS IN mm U.O.N.
- BUILDER TO CHECK AND CONFIRM ALL MEASUREMENTS, LEVELS & DETAILS PRIOR TO THE COMMENCEMENT OF ANY WORK
  OR FINANCIAL COMMITMENT. BUILDER TO CHECK AND CONFIRM MEASUREMENTS OF EXISTING BUILDING.
- THIS DRAWING TO BE READ IN CONJUNCTION WITH ALL BUILDING DESIGN DRAWINGS, ARCHITECTURAL NATSPEC SPECIFICATION, ALL CONSULTANTS DRAWINGS AND SPECIFICATIONS & MANUFACTURERS SPECIFICATION.
   ALL WORKMANSHIP AND MATERIALS TO BE IN ACCORDANCE WITH THE MOST CURRENT BUILDING REGULATIONS, S.A.A.
- CODES AND AUSTRALIA STANDARDS.

  6. CONCEPTS SHOWN ARE SUBJECT TO RELEVANT AUTHORITY APPROVALS.
- 7. FURNITURE, FIXTURE & LANDSCAPING FOR ILLUSTRATIVE PURPOSES ONLY.
  8. 3D IMAGES FOR ILLUSTRATIVE PURPOSES ONLY.

	(	CONCEPT DI	ESIGN	
	DRAWN WH	SCALE @ A3	DATE 2/04/2019 3:04:08 PM	
PROJECT NO. 8-0049				
	DRAWING S	SITE PLAN		
	DRAWING NO	CIZOO	REVISION D	

DRAWING NO. **SKO2** REVISION

# 4.2m Couples Deluxe tent with Bathroom & Kitchenette

ECO STRUCTURES AUSTRALIA

Our most popular product – 4.2m x 4.2m single room with 1.8m deep raised veranda deck and add on Bathroom Enclosure and Kitchenette.

They comply with the highest Building Code of Australia (BCA) standards and are engineered and manufactured to the maximum cyclonic wind rating of Australia for any structure (Region D).

### Inclusions of featured model

- RT12 Canvas walls and ceilings
- PVC Fly –upgrade
- WPC internal and external flooring
- Steps two tread
- Eco Anchors
- Floor joist and bearers Galvanized 200C
- Steel Structural Frame Hot dipped galvanized steel
- All fixing required for install
- Bathroom & Kitchen Enclosure





#### LONGREACH REGIONAL COUNCIL

# APPROVED PLAN

**Development Application:** Development Permit for Material Change of Use for *Tourist Park* **Lot:** Lot 162 on CP851193

Referred to in Council's Decision Notice

Approval Date: 16 May 2019 Application Number: DA18/19-48

Eco Structures Au

# 6.3m Family Deluxe tent with Bathroom & Kitchenette



Our larger popular product – 6.3m x 6.3m single room with 3m deep raised veranda deck, bathroom and bunkroom

They comply with the highest Building Code of Australia (BCA) standards and are engineered and manufactured to the maximum cyclonic wind rating of Australia for any structure (Region D).

## Inclusions of featured basic model

- RT12 Canvas walls and ceilings
- PVC Fly –upgrade
- WPC internal and external flooring
- Steps two tread
- Eco Anchors
- Floor joist and bearers Galvanized 200C
- Steel Structural Frame Hot dipped galvanized steel
- Bunkroom
- Sahara Bathroom Enclosure
- Kitchenette



# APPROVED PLAN

**Development Application:** Development Permit for Material Change of Use for *Tourist Park* **Lot:** Lot 162 on CP851193

Referred to in Council's Decision Notice

Approval Date: 16 May 2019
Application Number: DA18/19-48





# 6.3m Deluxe Gazebo with Kitchenette

ECO STRUCTURES

Our 6.3m x 6.3m Gazebo with 1.8m deep raised veranda deck and rear kitchen enclosure are a very popular addition to larger Glamping Retreats, a great gathering or entertaining place

They comply with the highest Building Code of Australia (BCA) standards and are engineered and manufactured to the maximum cyclonic wind rating of Australia for any structure (Region D).

# Inclusions of featured basic model

- RT12 Canvas walls and ceilings
- PVC Fly –upgrade
- WPC internal and external flooring
- Steps two tread
- Eco Anchors
- Floor joist and bearers Galvanized 200C
- Steel Structural Frame Hot dipped galvanized steel
- All fixing required for install
- Kitchenette-not priced



#### LONGREACH REGIONAL COUNCIL

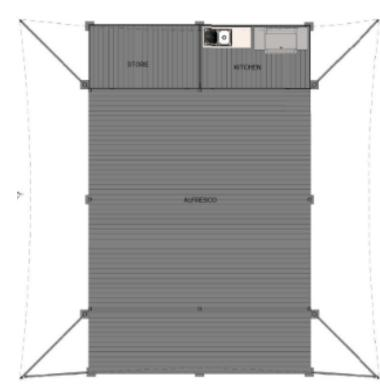
DIGITALLY STAMPED

APPROVED PLAN

**Development Application:** Development Permit for Material Change of Use for *Tourist Park* **Lot:** Lot 162 on CP851193

Referred to in Council's Decision Notice

Approval Date: 16 May 2019 Application Number: DA18/19-48



## **COUNTRY-WIDE WATER P/L**

43 Glenaura Drive, Tallai. 4213 Qld. countrywidewater@live.com.au

TEL 0418 230 850

Mobile: 0418 230 850

WEB www.countrywidewater.com.au

# **Site & Soil Wastewater Evaluation Report**

**FOR** 

## PROPOSED <u>EFFLUENT DISPOSAL</u> FOR

David & Tanya Neal
C/o Michel Group Services
Proposed Accommodation Cabins
Lot 162 Muttaburra Road , Longreach
Qld

LONGREACH REGIONAL COUNCIL

DIGITALLY STAMPED

APPROVED PLAN

**Development Application:** Development Permit for Material Change of Use for *Tourist Park* **Lot:** Lot 162 on CP851193

Referred to in Council's Decision Notice

Approval Date: 16 May 2019 Application Number: DA18/19-48 Issue No. 1 11<sup>th</sup> April 2019

CLIENT: David & Tanya Neal

**PREPARED & DESIGNED BY:** 

David Lonergan

Cert IV Domestic Waste Water & Environmental Plumbing . ( Qld ).

Building Services : Designer Hydraulic : Accreditation No : CC6068 G (Tas).

QBCC: Hydraulic Services Designer. QBCC Lic No: 1305650, Lic No: 66575, Lic No: 50064 GCCC Site & Soil Evaluator Registration No: ER075

Country-Wide Water Pty. Ltd.

Professional Indemnity Insurance Policy No : 005705

ABN: 60 561 482 213

**QBCC Lic No: 1305650** 

David M Lonergan Tas Accreditation No CC6068 G (Building Services : Designer Hydraulic). Qualified in the States of : Queensland & Tasmania.

- □ On-site Sewerage Systems Designer
- □ Industrial Waste Water Filtration

#### Member

- ☑ Irrigation Australia

**FILE NO: CWW:1736.19** 

#### 1 Introduction

1.1 Site Evaluator : David Lonergan : Hydraulic Services Designer .

Country-Wide Water Pty Ltd has been engaged by David & Tanya Neal to conduct a site and soil evaluation and provide an on-site Wastewater Management Report for the Proposed Accomodation Cabins within the property described as Lot 162 on which is situated at Lot 162 Muttaburra Road, Longreach. Qld 4730

1.2 Site Details. Proposed Accommodation Cabins.

Details:

#### Location

Site Address:	Lot 162 Muttaburra Road , Longreach, 4730 , Qld		
RP Description:	Lot 162 on Muttaburra Road , Longreach		
Parish:			
Council:	Longreach Regional Council		
Site Area:			
Dwelling Sizing:	Proposed Accomodation Cabins		
Building Envelope Sizing:			
Other Buildings Structures Present:	Proposed Accomodation Cabins Existing Residential Dwelling		

#### 1.3 Report References

- AS/NZS 1547:2000 On-Site Domestic Wastewater Management
- QPC Queensland Plumbing and Wastewater Code 15/1/2013
- Local Council (On-Site Sewerage Facility) Guidelines

#### 1.4 Report Objectives

- a) Identify sources and quantities of domestic effluent from the site.
- b) Examine and identify the existing soil conditions in relation to any proposed effluent disposal and its suitability.
- c) Provide information on any site constraints that may affect a proposed land application area.
- d) Identify any environmental considerations and possible impact.
- e) Provide detailed site specific recommendations for the treatment of wastewater and provide the most effective land application system for the effluent disposal installation.

#### 1.5 Scope of Work

In order to provide to the client an effective solution in regards to on site wastewater management the following scope of work has been undertaken.

a) A desktop study including a review of the proposed or existing development, site plans, aerial photographs, soil mapping of the area and geology charts.

- b) A site visit inspection was carried out by the site evaluator and an inspection of the surrounding environment to ascertain a proposed land application area and any potential on-site wastewater management constraints.
- c) The site evaluator has carried out Two borehole tests to a depth of 1200 mm below the ground level. Borehole tests to obtain recovery of the soil samples at horizon depths of 150mm, 300mm, 450mm, 600mm, 900mm, 1200mm. As required to prepare the required soil evaluation report.

#### 2 Site and Soil Assessment Report

The site evaluator has identified the following tabled characteristics on the 8<sup>th</sup> day of March in the year 2019.

These tabled characteristics relate to the proposed land application area.

#### 2.1 Soil & Site Characteristics

#### Table 1 Soil & Site Characteristics

Feature	Description
Slope	0.5% - 1.0 %
Configuration	Linear Planar
Vegetation Present Detail Existing	Full Direct Sunlight, Open Area, LAA To Be Seeded
Exposure	Full Sunlight Open Area
Run-off Potential	Open Area
Environmental concerns present water-ways etc.	N/A
Buildings/Structures	Proposed Accomodation Cabins
Site Drainage	Well Drained Soils
Aspect	Minimal Slope SSE 0.5 %
Other	Owners to maintain the LAA

#### 2.2 Site Soil Characteristics

On site the site evaluator has carried out a total of Three borehole tests using a Dormer 75mm diameter soil Auger to aid in the determination of a soil textural classification assessment. The site soil characteristics identified during the site soil evaluation are detailed in table 2.2 below. Hydraulic Auger Used On Site .

#### 2.3 Soil Characteristics

Table 2: Soil Characteristics

Borehole	Depth (m)	Soil Type (Description)	Structure	Category	Dispersive
1	0.0 → 0.3	Clay Loam Soils	Moderately Structured	Cat 4	No
	0.3 → 0.6	Clay Loam Soils	Moderately Structured	Cat 4	No
	0.6 → 0.9	Clay Loam Soils	Moderately Structured	Cat 4	No
2	0.0 → 0.3	Clay Loam Soils	Moderately Structured	Cat 4	No
	0.3 → 0.6	Clay Loam Soils	Moderately Structured	Cat 4	No
	0.6 → 0.9	Clay Loam Soils	Moderately Structured	Cat 4	No
3	0.0 → 0.3	Clay Loam Soils	Moderately Structured	Cat 4	No
	0.3 → 0.6	Clay Loam Soils	Moderately Structured	Cat 4	No
	0.6 → 0.9	Clay Loam Soils	Moderately Structured	Cat 4	No

The sub-soil examined during the site evaluators site inspection and testing have been classified in accordance with AS/NZS 1547:2000 as Clay Loam Soils. Category Four. Sandy Clay, high plasticity, fine to medium sand content, dry to moist. These soils are described as Moderately Structured with a permeability of >1.4 AS/NZS 1547: 2000. recommends a DIR: 25 mm / week of mm per for Clay Loam soils.

## 2.4 Site Separation Distances

The recommended separation distances for land application areas are specified in the Queensland Plumbing & Wastewater Code (QPW). The tables below provide this information. Site specific separation distances are detailed on the attached plan that relates to this specific site soil assessment.

Table 3: Setback distances for ( subsurface ) land application area for a greywater treatment plant or an on-site sewage treatment plan

Feature	Horizontal Separation Distance (mtrs)			
Distance from the edge of trench/bed excavation or subsurface irrigation distribution pipework to the nearest point of the feature.	Up Slope	Down Slope	Level	
Property boundaries, pedestrian paths, footings of buildings, walkways, recreation areas, retaining wall, footings.	2	4	2	

Feature	Horizontal Se	ontal Separation Distance (mtrs)		
In ground swimming pools.	6	6	6	
In ground potable water tank.	6 *	6 *	6 *	

# Table 3.5 ( surface spray)

# Setback Distances : Surface Irrigated Land Application Areas : Advanced Secondary On Site Sewerage Treatment Plants

Horizontal Separation Distance (mtrs)
Metres
2
6
6 * 10

<sup>\*</sup> Note:- For primary effluent the distance from an in-ground potable water tank must be 15 mtrs.

Table 4: Setback distances for on-site sewerage facilities and greywater use facilities. (Protection of surface water and groundwater)

Feature	Separation	Distance	(metres)
For On-Site – see Appendix 1	Advanced Secondary	Secondary	Primary *
For Greywater – see T1A or T1B	High	Medium	Low
Top of bank of permanent water course; or Top of bank of Intermittent water course; or Top of bank of a lake, bay or estuary or, Top water level of a surface water source used for agriculture, aquaculture or stock purposes or; Easement boundary of unlined open stormwater drainage channel or drain.  Bore or a dam used or likely to used for human and or domestic consumption	10	30	50
Unsaturated soil depth to a permanent water table (vertically)	0.3	0.6	1.2

<sup>\*</sup> Note:- Primary effluent typically has a BOD (Biochemical Oxygen Demand) of between 120-240 mg/L and Total Suspended Solids of between 65-180 mg/L.

#### 2.5 On-Site Evaluation Assessment and Calculations

On-site soil test procedures and evaluation at the site have determined that the most suitable form of on-site sewerage treatment is to install a centralised STP. Twin Envirocycle 10NR. Advanced Secondary On Site Sewerage Treatment Plants C/w 10,000 litre balance tank. CEA: 06/2015

On-site soil testing procedures and evaluation of the land application area available, it is recommended that the following form of effluent disposal be adopted: Surface Spray System

#### **Wastewater Flow Calculations**

Site: Lot 162 Muttaburra Road , Longreach, 4730, Qld,

Table 5 Loading based on 75 % occupancy rate

Accom Cabins	Population Equivalent	Typical Wastewater Flow L/person/day	Daily Wastewater Flow (L/day)	Daily Wastewater Flow (L/day)	Weekly Loadings	DIR 25 LAA M2
10 X 1 bed	2	115	230 @ 75%	1725 L/day	12075	
5 X 2 bed	3	115	230 & 75%	1293 L/day	9056	
Totals					21,131	845.25

#### The Effluent Disposal System Will Be Installed As 981 m2.

The following Calculations will apply:

#### **SITE SOILS**

Clay Loam Soils, Sandy Loam Soils, Moderate - Highly Structured, Imperfectly Drained - Moderately Well Drained, Ksat > 1.0, DIR: 25mm/Week, Slope 1%, Full Sunlight, Open Area, Light Scrub / Grasses Coverage.

#### **CALCULATIONS**

#### **Proposed Accomodation Cabins**

(A) Cabs TA1 - TA10: Two (2) Persons per Cabin (75% Occupancy)

**Hence :** 2 Persons x 10 Cabins = Twenty Persons

**Hence :** 20 Persons x 115L per Person per Day = 2300L/Day **Hence :** 2300L/Day @ 75% Occupancy = 1725L/Day ( Total )

(B) Cabins TB1 - TB5: Three (3) Persons per Cabin (75% Occupancy)

**Hence :** 3 Persons x 5 Cabins = Fifteen ( 15 ) Persons **Hence :** 15 Persons x 115L per Person per Day = 1725L/Day **Hence :** 1725L/Day @ 75% Occupancy = 1293.75L/Day ( Total )

**Total Loading :** 1725L + 1293.75L = 3018.75L/Day **Hence :** 3018.75L/Day x 7 Days = 21,131.25L/Week

**Hence :** 21,131.25L/Week Divide by DIR : 25mm/Week = 845.25

#### **LAND APPLICATION AREA**

Surface Spray QCV Valve System 981m2

**Install As:** Eight (8) QCV Valve System

**Install As:** Four (4) Zones - 2 Zones x 2 QCV Valves per S.T.P.

**Install As:** Hose Length 5.75m + 0.5m Plume - Radius

**Install As:** Two (2) Port Indexing Valves Required per S.T.P.

**See Plan** 

### H.S.T.P.

Proposed Twin **Envirocycle Model 10NR** Advanced Secondary

Sewerage Treatment Plants (10EP) CEA 06/2015

**Note:** 10,000L Balance Preliminary Tank Required c/w

Twin Discharge Pumps & Timed Control System

**Note:** 2 x 3000L Holding Tanks ( See Plan ) c/w Discharge

Pump Required - 50mm PN12.5 Discharge Line to the Balance Tank

Note: 10,000 I balance / holding tank to be installed to cater for peak loading.

Tank to be fitted with pump-out capability to allow for pump out if so required.

#### 2.6 Proposed Land Application Area Required :

The area that will be required for the land application of effluent disposal via surface irrigation has been calculated to be installed as **981 m2**. Refer to the design drawings supplied with this report for the required installation criteria.

The above calculation along with the design provided is to be seen as a minimum requirement.

# 3 Site Wastewater Management

#### 3.1 On-Site Wastewater Treatment System

It is proposed that a twin  $\,$  aerobic wastewater treatment plant system c/w 10,000 balance tank be installed to cater for all wastewater produced by the proposed accommodation  $\,$  location Lot 162 Muttaburra Road , Longreach, Qld . 4730 .

Table 6 below shows the effluent quality criteria for advanced secondary treated effluent.

Table 6: Advanced Secondary Effluent Quality

Parameter	Level
Biochemical Oxygen Demand (BODs)	10mg/L
Total Suspended Solids (SS)	10mg/L
Total Nitrogen (TN)	10mg/L
Total Phosphorous (TP)	5mg/L
Thermotolerant Coliform (org/100mL)	10 organisms

Note: - Under Section 91 of the Plumbing and Drainage Act 2013, Chief Executive Approval is required for an On-Site Sewerage Treatment Plant where the sewerage generated on the property is less than that of 21 equivalent persons. Performance criteria - refer to the Queensland Plumbing and Wastewater Code Part 5 P1,P2, P3, P4, published 15/1/2013.

The Chief Executive Approval number will be noted on the effluent disposal design plans that make up part of this said report.

#### 3.2 Proposed Land Application Area for Effluent Disposal Installation & Maintenance

A land application system must be constructed, installed and maintained in such a manner as to:-

- a) complete the treatment, uptake and absorption of the final effluent within the boundaries of the approved application area.
- b) Avoid the likelihood of the creation of unpleasant odours or the accumulation of offensive matter.
- c) Avoid the likelihood of the ingress of effluent, foul air or gasses entering buildings.
- d) Avoid the likelihood of stormwater run-off entering the system.
- e) Avoid the likelihood of root penetration or ingress of ground water entering the system.
- f) Protect against internal contamination.
- g) Provide adequate access for maintenance.
- h) Provide and incorporate adequate provisions for effective cleaning.
- i) Avoid the likelihood of unintended or uncontrolled discharge.
- j) Avoid the likelihood of blockage and leakage.
- k) Avoid the likelihood of damage from superimposed loads or ground movement.
- Provide ventilation to avoid the likelihood of foul air and gasses from accumulating in the system.
- m) Minimise nuisance eg noise to the occupants of neighbouring properties and
- n) Ensure that the installation throughout its design life will continue to satisfy the requirements of items (a) to (m).

The above detailed performance criteria is in accordance with the Queensland Plumbing and Wastewater Code Part 3. P1.

The required designed effluent disposal method will be detailed with all required relevant information and installation criteria on the site specific effluent design plan. That is to say the method of effluent disposal will be site relevant and detailed in depth on the design plans that relate directly to that site location.

#### 4 Servicing and Maintenance

#### 4.1 The Manufacturer

The manufacturer of the On-Site Sewerage Treatment System shall provide a comprehensive and detailed operation and maintenance instructions to authorised service personnel. The manual must be written in English and it must be written so that it can be easily understood.

The supplier/manufacturer will provide a registered maintenance contract to the home owner in accordance with the normal required schedule maintenance of the installed on-site sewerage treatment system.

#### 4.2 Land Application Maintenance

- On-site systems generally operate more efficiently when the wastewater load is minimised and 'shock loads' are avoided. Heavy water use activities such as laundering and showering should be evenly spread over the day and week.
- Only detergents that are low in sodium and phosphorus should be used. Do not allow large volumes of bleaches, disinfectants, whiteners or spot removers to enter the system.

- Do not allow large volumes of food and cooking oils to enter the system and do not install an in-sink macerator.
- The in-line strainer must be cleaned every few months to prevent clogging, and serviced by the service provider on all regular servicing.
- Quarterly servicing must include measurement of the sludge and scum levels, and a check of the outlet and inlet junctions for blockages.
- The service provider must flush and maintain the irrigation system quarterly.
- Surface water diversion mounds and drains must be regularly maintained to prevent stormwater entering the irrigation area.
- The grass must be regularly mowed and the clippings removed from the site to maintain the nutrient uptake rate within the irrigation area.

#### 5 References and Data

#### 5.1 Regulating Reference Material

- AS/NZS 1547:2000 On-site domestic wastewater management. Standards Australia International Ltd and Standards NZ ISBN073373439.
- Queensland Plumbing and Wastewater Code 15/1/2013. Department of Local Government, Planning, Sport and Recreation.
- Queensland Department of Natural Resources "On-site sewerage Facilities Guidelines for Vertical and Horizontal Separation Distance".
- Refer to the Local Authority Standard Conditions and helpful hints for domestic wastewater treatment plant maintenance.

#### 6 General

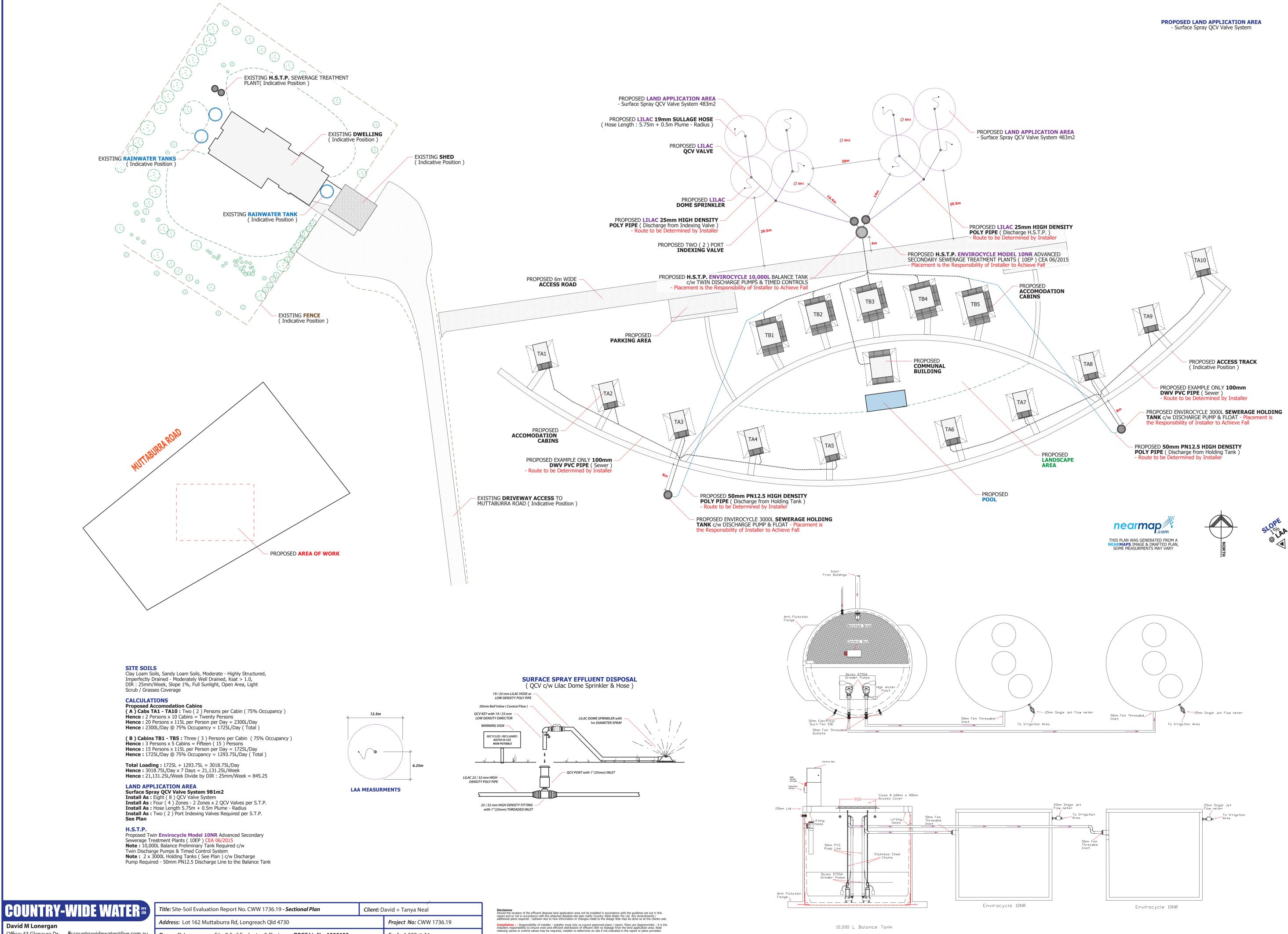
Should the location of the effluent disposal land application area not be installed in accordance with the guidelines set out in this report and or not in accordance with the attached detailed site plan notify Country-Wide Water Pty Ltd. Any amendments / additional plans required : redrawn due to new information or changes made to the design that may be required will be done so at the clients cost.

Installation: Responsibility of Installer: Installer must only use council approved plans / report. Plans are diagrammatic: it is the installers responsibility to ensure even and efficient distribution of effluent with no leakage from the land application area. Note Indexing valves or control valves may be required: installer to determine on site if not indicated in the report or plans provided.

HSTP to be installed to manufactures specifications and in accordance with the governing authority guidelines . Country-Wide Water Pty Ltd has been commissioned to design an appropriate effluent disposal design system for this property . The installation and ongoing maintenance of the HSTP and land application area is the responsibility of others . Signed .

David M Lonergan: site & soil evaluator: QBCC Lic No 1305650.

**Country-Wide Water Pty Ltd** 



# David M Lonergan

Office: 43 Glenaura Dr **E:** countrywidewater@live.com.au Tallai Qld 4213 **P:** (07) 5569 0497 **M:** 0418 230 850

W:www.countrywidewater.com.au

*Drawn:* D. Lonergan : Site & Soil Evaluator & Designer *QBCC Lic No. 1305650* **Scale:** 1:500 @ A1 *Date:* 11/04/19 Amended Document #: CWW 1736.19

HSTP: - to be installed to manufactures specifications and in accordance with the governing authority guidelines. Country Wide Water Pty Ltd has been comissioned to design and appropriate effluent disposal design system for this property. The installation and ongoing maintenance of the HSTP and land application area is the responsibility of others.